MONTHLY EM&A REPORT

The Jockey Club CPS Limited

Central Police Station Conservation and Revitalisation Project: *Fifth Monthly EM&A Report* (1 March to 31 March 2012)

Issue Date: April 2012

Environmental Resources Management

21/F Lincoln House 979 King's Road Taikoo Place Island East, Hong Kong Telephone: (852) 2271 3000 Facsimile: (852) 2723 5660 E-mail: post.hk@erm.com http://www.erm.com

MONTHLY EM&A REPORT

The Jockey Club CPS Limited

Central Police Station Conservation and Revitalisation Project: *Fifth Monthly EM&A Report* (From 1 March to 31 March 2012)

Issue Date: April 2012

Reference 0095646

For and on behalf of ERM-Hong Kong, Limited			
Approved b Signed:	y: Frank Wan		
Position: _	Partner		
Certified by: (Enviro	nmental Team Leader – Winnie Ko)		
Date:	17 April 2012		

This report has been prepared by ERM-Hong Kong, Limited with all reasonable skill, care and diligence within the terms of the Contract with the client, incorporating our General Terms and Conditions of Business and taking account of the resources devoted to it by agreement with the client.

We disclaim any responsibility to the client and others in respect of any matters outside the scope of the above.

This report is confidential to the client and we accept no responsibility of whatsoever nature to third parties to whom this report, or any part thereof, is made known. Any such party relies on the report at their own risk.

1	INRODUCTION	1			
1.1	PURPOSE OF THE REPORT	1			
1.2	STRUCTURE OF THE REPORT	1			
2	PROJECT INFORMATION	3			
2.1	BACKGROUND	3			
2.2	SITE DESCRIPTION	3			
2.3	CONSTRUCTION ACTIVITIES	3			
2.4	PROJECT ORGANISATION	4			
2.5	STATUS OF ENVIRONMENTAL APPROVAL DOCUMENTS	4			
3	ENVIRONMENTAL MONITORING REQUIREMENTS	6			
3.1	Noise Monitoring	6			
3.1.1	Monitoring Location	6			
3.1.2	Monitoring Parameters, Frequency and Programme	6			
3.1.3	Monitoring Equipment and Methodology	6			
3.1.4	Event / Action Plan	7			
3.1.5	Mitigation Measures	7			
3.2	CULTURAL HERITAGE	7			
3.2.1	Vibration Monitoring	7			
3.2.2	Mitigation Measures	8			
3.3	LANDSCAPE AND VISUAL MONITORING	8			
3.3.1	Mitigation Measures	8			
3.4	ENVIRONMENTAL REQUIREMENTS IN CONTRACT DOCUMENTS	8			
4	IMPLEMENTATION STATUS ON ENVIRONMENTAL PROTECTION REQUIREMENTS	9			
5	MONITORING RESULTS	10			
5.1	Noise	10			
5.2	Cultural Heritage	10			
5.3	LANDSCAPE AND VISUAL	10			
5.4	WASTE MANAGEMENT	11			
6	ENVIRONMENTAL SITE INSPECTION	12			
7	ENVIRONMENTAL NON-CONFORMANCE	13			
7.1	SUMMARY OF MONITORING EXCEEDANCE	13			
7.2	SUMMARY OF ENVIRONMENTAL NON-COMPLIANCE	13			
7.3	SUMMARY OF ENVIRONMENTAL COMPLAINT	13			
7.4	SUMMARY OF ENVIRONMENTAL SUMMONS AND SUCCESSFUL PROSECUTION				

FUTURE KEY ISSUES 8

8.1	Key Issues for the Coming Month	15
8.2	MONITORING SCHEDULE FOR THE NEXT MONTH	15
8.3	CONSTRUCTION PROGRAMME FOR THE NEXT MONTH	15
9	CONCLUSIONS	16

LIST OF TABLES

Table 2.1	Summary of Construction Activities Undertaken from 1 March
	to 31 March 2012

- Table 2.2 Summary of Environmental Licensing, Notification and Permit Status
- Table 3.1
 Construction Phase Noise Monitoring Station
- Table 3.2 Noise Monitoring Equipment
- Table 3.3 Action and Limit Levels for Construction Noise Monitoring
- Table 3.4 Alert, Alarm and Action (AAA) Levels for Vibration Monitoring
- Table 3.5 Event and Action Plan for Vibration Monitoring
- Table 4.1 Status of Required Submissions
- Table 5.1 Findings of Monthly Tree Inspection in the Reporting Period
- Table 5.2 Quantities of Waste Generated from the Project
- Table 7.1 Summary of Complaint Received
- Table 8.1 Construction Works to be Undertaken in the Coming One Month

LIST OF ANNEXES

Annex A	Locations of Works Areas and the Surroundings
Annex A1	Project Location
Annex A2	Declared Monuments within the Project Site

- Annex A3 Site Layout Plan marked with Works
- Annex B Project Organization Chart and Contact Detail
- Annex C Locations of Noise Monitoring Stations and Noise Sensitive Receivers

- Annex D Monitoring Schedule of the Reporting Period and the Next Month
- Annex E **Calibration Reports for Calibrators and Sound Level Meters**
- Annex F **Event /Action Plans for Noise**
- **Summary of Implementation Status** Annex G
- Annex H **Noise Monitoring Results**
- Annex I **Construction Programme for the Project**

Annex J	Tree Inspection Reports
Annex K	Environmental Complaint, Environmental Summon and Prosecution Log

Annex L Records of Vibration Monitoring

EXECUTIVE SUMMARY

The construction works of **Central Police Station Conservation and Revitalisation Project** commenced on 24 October 2011. This is the fifth monthly Environmental Monitoring and Audit (EM&A) report presenting the EM&A works carried out during the period from 1 March to 31 March 2012 in accordance with the EM&A Manual.

Summary of Construction Works undertaken during Reporting Period

The major construction works undertaken during the reporting period include:

- Trial pit excavation;
- Sundry enabling/ open up works (Blocks 2, 4, 6, 7 & 8);
- Asbestos abatement work (Phase 2);
- Demolition works (Phase 2); and
- Installation of piezometers.

Environmental Monitoring and Audit Progress

A summary of the monitoring activities in this reporting period is listed below:

• Construction noise monitoring during normal weekdays at each monitoring station	5 times
Joint environmental site inspection	1 time
Joint heritage site inspection	1 time
Landscape & visual monitoring	1 time
Tree inspection	1 time
Vibration monitoring at each monitoring station	8 times

<u>Noise</u>

5 sets of 30-minute construction noise measurements were carried out at each of the monitoring stations (NM2 and NM6) during normal weekdays of the reporting period. No exceedance of Action and Limit Levels of construction noise was recorded during the reporting period.

Cultural Heritage

Eight vibration measurement events were carried out at each vibration monitoring station for Phase 2 demolition works during the reporting period. No exceedance of the Alert, Alarm and Action Levels was recorded during the reporting period. Heritage site audit was conducted on 20 March 2012. The Contractor has generally implemented the mitigation measures as recommended.

Landscape & Visual

Landscape and visual monitoring has commenced since October 2011 on a monthly basis. Tree inspection has been conducted on 19 March 2012 by the arborist during the reporting period. A few observations were identified and mitigation measure was recommended for the Contractor to implement.

Waste Management

Wastes generated from this Project include inert construction and demolition (C&D) materials and non-inert C&D materials. A total of 410.54 tonnes of inert C&D material and 28.56 tonnes of non-inert C&D materials were generated during the reporting period. The non-inert C&D materials and general refuse generated from the Project were disposed of at the SENT Landfill. 21,700 kg of steel materials were generated and were sent to recyclers for recycling. No paper/cardboard packaging and plastic was collected for recycled. 3,200 kg of chemical waste (asbestos) was generated during the reporting period.

Environmental Site Inspection

A joint environmental site inspection was carried out by the representatives of the Contractor, the IEC and the ET on 20 March 2012. No major issues with environmental implications were observed.

Environmental Exceedance/Non-conformance/Compliant/Summons and Prosecution

No exceedance of the Action and Limit Levels of construction noise was recorded at designated monitoring stations during the reporting period.

No exceedance of the Alert, Alarm and Action Levels of vibration was recorded during the reporting period.

No non-compliance event was recorded during the reporting period.

There were four complaints (related to noise nuisance and glare) received during the reporting period.

No summons/prosecution was received during the reporting period.

Future Key Issues

Works to be undertaken in the next month include:

- Trial pit excavation;
- Demolition works (Phase 2);

- Piling works; and
- Trial piling works and preservation by record.

Potential environmental impacts arising from the above construction activities are mainly associated with dust, construction noise, site runoff and waste management.

ENVIRONMENTAL RESOURCES MANAGEMENT

1 INRODUCTION

ERM-Hong Kong, Limited (ERM) was appointed by the Jockey Club CPS Limited (the CPS Ltd) as the Environmental Team (ET) to undertake the Environmental Monitoring and Audit (EM&A) programme for the **Central Police Station Conservation and Revitalisation Project** (the Project).

1.1 PURPOSE OF THE REPORT

This is the fifth EM&A report which summarises the impact monitoring results and audit findings for the EM&A programme during the reporting period from **1 March** to **31 March 2012**.

1.2 STRUCTURE OF THE REPORT

The structure of the report is as follows:

Section 1 : **Introduction** details the scope and structure of the report.

Section 2: Project Information

summarises background and scope of the Project, site description, project organization and contact details, construction programme, the construction works undertaken and the status of Environmental Permit(s)/License(s) during the reporting period.

Section 3: Environmental Monitoring Requirement

summarises the monitoring parameters, monitoring programmes, monitoring methodologies, monitoring frequency, monitoring locations, Action and Limit Levels, Event/Action Plans, environmental mitigation measures as recommended in the EIA report and relevant environmental requirements.

Section 4 : Implementation Status on Environmental Protection Requirements

summarises the implementation of environmental protection measures during the reporting period.

Section 5: Monitoring Results

summarises the monitoring results obtained in the reporting period.

Section 6 : **Environmental Site Inspection** summarises the audit findings of the weekly site inspections undertaken within the reporting period.

Section 7: Environmental Non-conformance

summarises any monitoring exceedance, environmental complaints and environmental summons within the reporting period.

Section 8: Future Key Issues

summarises the impact forecast and monitoring schedule for the next reporting month.

Section 9: Conclusions

2.1 BACKGROUND

The Chief Executive (CE)'s 2007-2008 Policy Address highlighted revitalisation as the guiding principle of heritage conservation and the Project was one of the specific proposals put forward by the CE in the same Policy Address. At the meeting of the Executive Council (ExCo) on 15 July 2008, the ExCo advised and the CE ordered that Government should enter into a partnership with the Hong Kong Jockey Club (HKJC) in the form of an agreement (or agreements) to take forward the conservation and revitalisation of the CPS project based on various guiding parameters. The Project is now being undertaken in partnership with the Development Bureau of the HKSAR Government. The HKJC has taken on board the decision at the ExCo meeting and further investigated the design and implementation of the Project. The Project is now implemented by the CPS Limited.

2.2 SITE DESCRIPTION

The location of the Project Site is shown in *Annex A1*. The Site is bounded by Hollywood Road to the north, Arbuthnot Road to the east, Chancery Lane to the south and Old Bailey Street to the west.

The Site comprises three Declared Monuments designated under the *Antiquities and Monuments Ordinance* in 1995. They are:

- Central Police Station;
- Former Central Magistracy; and
- Victoria Prison Compound.

They are collectively named the Central Police Station (CPS). *Annex A2* shows the location of the Declared Monuments within CPS and the buildings within the CPS.

2.3 CONSTRUCTION ACTIVITIES

A summary of the major construction activities undertaken in this reporting period is shown in *Table 2.1* and illustrated in *Annex A3*.

Table 2.1Summary of Construction Activities Undertaken from 1 March to 31 March2012

Construction Activities Undertaken

- Trial pit excavation
- Sundry enabling/Open up works (Blocks 2, 4, 6, 7 & 8)
- Asbestos abatement work (Phase 2)
- Demolition works (Phase 2)
- Installation of piezometers

2.4 PROJECT ORGANISATION

The Project organisation chart and contact details are shown in *Annex B*.

2.5 STATUS OF ENVIRONMENTAL APPROVAL DOCUMENTS

A summary of the relevant permits, licences, and/or notifications on environmental protection for this Project since the granting of the EP in April 2011 is presented in *Table 2.2*.

Table 2.2 Summary of Environmental Licensing, Notification and Permit Status

Permit/ Licences/ Notification	Reference	Validity Period	Remarks
Environmental Permit (EP)	EP-408/2011	Throughout the Contract	Permit granted on 18 April 2011
Notification of Construction Works as required under <i>Air</i> <i>Pollution Control</i> (<i>Construction Dust</i>) <i>Regulation</i>	Ref. No. 332920	Throughout the Contract	-
Registration of Waste Producer under Waste Disposal Ordinance	Waste Producer No.: 5213-122-G2347-25	Throughout the Contract	-
Effluent Discharge License under Water Pollution Control Ordinance	License No. WT00010633-2011	21 Oct 2011 – 31 Oct 2016	-
Notification of Commencement of Asbestos Abatement Work under <i>Air</i> <i>Pollution Control</i> <i>Ordinance</i>	-	Throughout the Contract	EPD's letter (EPD's ref.: (5) in EPAC/A/4/000/23 3 II) dated 2 December 2011 satisfied that the content of the asbestos abatement plan (Report No.: 0210/11/ED/0078A) is in accordance with the APCO
Approval of Asbestos	-	Earliest	EPD's letter (EPD's

Permit/ Licences/ Notification	Reference	Validity Period	Remarks
Abatement Work (Phase 2)		commencement date on 26 January 2012.	ref:() in EPAC/A/4/000/23 3) dated 18 January 2012.
Amended Environmental Permit (EP)	EP-408/2011/A	Throughout the Contract	Permit granted on 10 January 2012
Amended Environmental Permit (EP)	EP-408/2011/B	Throughout the Contract	Permit granted on 22 March 2012

3.1 NOISE MONITORING

3.1.1 Monitoring Location

The construction noise monitoring locations are listed in *Table 3.1* and are shown in *Annex C*.

Table 3.1Construction Phase Noise Monitoring Station

Monitoring Location	Proposed Construction Noise Monitoring Station		itoring Station	
	ID in EM&A Manual	ID	Type of Measurement	Remark
Rooftop of Ho Fook Building	N2	NM2	Façade	-
Rooftop of Chancery Mansion		NM6	Façade	Accesses to the original proposed monitoring location in the EM&A Manual, Chancery House (N5), were denied; alternative location of Chancery Mansion (N6), were therefore proposed and approved by the Authorised Person (AP), the Independent Environmental Checker (IEC) and EPD.

The noise sensitive receivers are also shown in *Annex C*.

3.1.2 Monitoring Parameters, Frequency and Programme

Weekly construction noise monitoring was conducted in accordance with the requirements stipulated in the EM&A Manual. The monitoring programme for this reporting period is shown in *Annex D*.

The construction noise levels were measured in terms of A-weighted equivalent continuous sound pressure level (L_{eq}) in decibels dB(A). $L_{eq (30min)}$ were used as the monitoring parameter for the time period in between 0700 – 1900 hours on normal weekdays. Supplementary information for data auditing, two statistical sound levels L_{10} and L_{90} - the levels exceeded for 10 and 90 percent of the time respectively, were also recorded during the monitoring for reference. The measured noise levels were logged in every 5 minutes throughout the impact monitoring period.

3.1.3 Monitoring Equipment and Methodology

Construction noise measurements were conducted in accordance with the calibration and measurement procedures as stated in *Annex – General Calibration and Measurement Procedures* of *Technical Memorandum on Noise from Construction Work other than Percussive Piling (GW-TM)* issued under the *Noise Control Ordinance (NCO)* (Cap 400).

The sound level meters and calibrator used for the noise measurement, as listed in *Table 3.2*, complies with the IEC 651: 1979 and 804:1985 (Type 1) specifications. The calibration certificates of the sound level meters are appended in *Annex E*.

Table 3.2Noise Monitoring Equipment

Monitoring Stations	Monitoring Equipment (Sound Level Meter and Calibrator)
NM2, NM6	<u>Calibrator</u> Rion NC-73 (S/N 10997142)
	<u>Sound Level Meter</u> Rion-NL52 (S/N 00710259)

Immediately prior to and following the noise measurements, the accuracy of the measurement equipment was checked using an acoustic calibrator generating a known sound pressure level at a known frequency.

Measurements were accepted as the calibration level from before and after the noise measurement agree to within 1.0 dB.

3.1.4 Event / Action Plan

Table 3.3Action and Limit Levels for Construction Noise Monitoring

Noise Monitoring	Noise Criteria,	Remark
Location	Leq(30mins), dB(A)	
NM2, NM6	75	Applicable during 0700 – 1900 hours,
		Monday to Saturday.

The Event / Action Plan (EAP) for noise monitoring is presented in Annex F.

3.1.5 *Mitigation Measures*

The mitigation measures in accordance with the EP, EIA and EM&A Manual and their implementation status are presented in *Annex G*.

3.2 CULTURAL HERITAGE

3.2.1 Vibration Monitoring

In accordance with the EM&A Manual, vibration monitoring is required and the vibration control limits and vibration monitoring proposal are defined by a specialist for AMO's approval.

There are five phases/stages of vibration monitoring to be carried out for demolition works, namely Initial Reading Phase, Monitoring Stage 1, Monitoring Stage 2, Monitoring Stage 3 and Monitoring Stage 4. The monitoring location is shown in *Annex L*.

A set of initial readings was recorded at least three days prior to commencement of each stage of demolition works. Vibration monitoring was conducted on the days with demolition works. The vibration measurement was conducted for duration of 5 minutes at each location with demolition works.

The Alert, Alarm and Action (AAA) Levels are to be implemented during the vibration monitoring and shown in *Table 3.4*.

Table 3.4Alert, Alarm and Action (AAA) Levels for Vibration Monitoring

Instrument Type	Item Monitored	Alert Level	Alarm Level	Action Level
Vibration Monitoring	Horizontal Movement	2.0 mm/s	2.5 mm/s	3.0 mm/s

The Event / Action Plan (EAP) for vibration monitoring is shown in Table 3.5.

Table 3.5Event and Action Plan for Vibration Monitoring

Events	Action
Exceedance of Alert Level	Notify Management Contractor
Exceedance of Alarm Level	Notify Authorised Person/ Resident Engineer
Exceedance of Action Level	Cease Works and submit mitigation

3.2.2 *Mitigation Measures*

Cultural heritage mitigation measures in accordance with the EP, EIA and EM&A Manual were implemented by the Contractor and the implementation status is given in *Annex G*.

3.3 LANDSCAPE AND VISUAL MONITORING

In accordance with the EM&A Manual, inspections of affected trees were conducted by an experienced and appropriately trained arborist. All irregularities that deviate from the recommended tree protection measures or could impose deleterious impacts on the protected trees were reported. Besides, implementation of mitigation measures for landscape and visual resources recommended in the EIA Report were also monitored during the site inspection.

3.3.1 *Mitigation Measures*

Landscape and visual mitigation measures in accordance with the EP, EIA and EM&A Manual were implemented by the Contractor and the implementation status is given in *Annex G*.

3.4 Environmental Requirements in Contract Documents

The environmental requirements as specified in the contract documents were reviewed and were covered in the EIA's requirements.

IMPLEMENTATION STATUS ON ENVIRONMENTAL PROTECTION REQUIREMENTS

The Contractor has generally implemented environmental mitigation measures and requirements as stated in the EIA Report, the EP and EM&A Manual and the contract documents. The implementation status during the reporting period is summarized in *Annex G*.

Status of required submissions under the EP during the reporting period is presented in *Table 4.1*.

Submission		Submission Date
EP Condition		
Condition 2.3	Proposal of Procedures for Handling Enquiries, Complaints and Request for Information Concerning the Environmental Effects of Construction Works of the Project	6 March 2012
Condition 3.4	Fourth Monthly EM&A Report	14 March 2012
Appendix Part A Condition 2(k)	Vibration Monitoring Proposal for Trial Piling Works	22 March 2012
EM&A Manual		
-	Application for Variation of the EP (EP- 408/2011/A)	8 March 2012
Section 10.4	First Quarterly EM&A Report	9 March 2012

Table 4.1Status of Required Submissions

4

5.1 NOISE

A total of 5 sets of 30-minute construction noise measurements were carried out at the monitoring stations (NM2 and NM6) during normal weekdays of the reporting period. The monitoring results together with graphical presentations are presented in *Annex H*. The local impacts observed near the monitoring stations of NM2 and NM6 were summarised below:

- NM2: construction noise from activities in the Project Site including the use of compressor, breaker, lifting, excavator and crawler crane and traffic noise from Old Bailey Street.
- NM6: construction noise from activities in the Project Site including the use of compressor, breaker, lifting, excavator and crawler crane and traffic noise from Chancery Lane.

No exceedance of Action and Limit Levels of construction noise was recorded during the reporting period.

5.2 CULTURAL HERITAGE

An Initial Reading Phase (ie baseline) monitoring was conducted on 24 February 2012 for Phase 2 demolition works. Eight vibration monitoring were conducted on 3, 10, 12, 13, 14, 15, 16 and 17 March 2012 for Phase 2 monitoring for the demolition works of spiral staircase, building No. 16, J and K. No demolition work for Phase 1 was conducted during 5 to 17 March 2012.

During 18 to 31 March 2012, demolition work for exclude Wall 10 near building No.18 has been conducted for Phase 1. Minor demolition work has been conducted between building No. 3 and 8 and demolition work has been conducted at building No. 16 for Phase 2.

The records of vibration monitoring are shown in *Annex L*. All monitoring results were below the Alert/Alarm/Action Levels.

Monthly heritage site audit was conducted on 20 March 2012 by the Heritage Checker. The follow-up actions recommended in the February audit have been implemented.

5.3 LANDSCAPE AND VISUAL

The tree inspection was conducted by the arborist on 19 March 2012 and major findings and recommendations in the reporting period are summarised as *Table 5.1.* The tree inspection report is contained in *Annex J*.

Table 5.1Findings of Monthly Tree Inspection in the Reporting Period

Tree No.	Botanical Name	Overall Health Condition	Arborist's Observations / Recommendations
19 March 2	012		
Tree -5	Mangifera indica	Good	Remove seedlings of "Dimocarpus Longan" from the planter.
Tree -6	Aleurites moluccana	Fair	
Tree-7	Aleurites moluccana	Fair	
Tree-8	Plumeria rubra	Fair	Remove all barded wires away from the trunk.
Tree-9	Araucaria cunninghamia	Fair	Remove all barded wires away from the trunk.
Tree-11	Dracaena marginata	Fair	

The follow-up actions recommended in the February inspection have been implemented.

5.4 WASTE MANAGEMENT

Wastes generated from this Project include inert construction and demolition (C&D) materials and non-inert C&D materials. Non-inert C&D materials were made up of wastes such as general refuse. With reference to relevant handling records and trip tickets of this Project, the quantities of different types of waste generated in the reporting period are summarised in *Table 5.2*. The non-inert C&D materials and general refuse generated from the Project were disposed of at the SENT Landfill. 21,700 kg of metals and no paper/cardboard packaging nor plastics were generated. 3,200 kg of chemical waste (asbestos) was generated during the reporting period.

Table 5.2Quantities of Waste Generated from the Project

Month /	Quantity					
Year	C&D C&D Chemical Recycled materials				ls	
	Materials (inert) ^(a)	Materials (non-inert) ^(b)	Waste (c)	Paper / cardboard	Plastics	Metals
February -	410.54	28.56	3,200	0 kg	0 kg	21,700
March 2012	tonnes	tonnes	kg	0 Kg	0 Kg	21,700 kg

Notes:

 (a) Inert C&D materials include bricks, concrete, building debris, rubble and excavated soil. Inert C&D materials will be collected by private licensed collector.

(b) Non-inert C&D materials include wastes such as general refuse which were disposed of at SENT Landfill. A total of 21,700 kg of metals was sent to recyclers for recycling during the reporting period. No paper/cardboard and plastics were sent to recyclers.

(c) If necessary, the conversion factor of 3/4 load of dumping truck being equivalent to 6.5 m^3 by volume was used.

6 ENVIRONMENTAL SITE INSPECTION

Joint environmental site inspection was conducted in the reporting period on 20 March 2012. The joint environmental site inspection was carried out by the representatives of the Contractor, IEC and the ET. There was no non-compliance recorded during the site inspections.

No major issues with environmental implications were observed during the site inspection.

7 ENVIRONMENTAL NON-CONFORMANCE

7.1 SUMMARY OF MONITORING EXCEEDANCE

No exceedance of the Action and Limit Levels of construction noise and Alert, Alarm and Action Levels of vibration were recorded during the reporting period.

7.2 SUMMARY OF ENVIRONMENTAL NON-COMPLIANCE

No non-compliance event was recorded during the reporting period.

7.3 SUMMARY OF ENVIRONMENTAL COMPLAINT

Table 7.1Summary of Complaint Received

Date	Means by which complaint was received	Nature of complaint
2 March 2012	Gammon Construction Limited	Noise and glare nuisance
7 March 2012	Gammon Construction Limited	Noise nuisance
22 March 2012	Hong Kong Jockey Club	Noise nuisance
28 March 2012	Gammon Construction Limited	Noise nuisance

Four complaints about noise and glare nuisance were received during reporting period. On 2 March, a complaint on noise generated from people speaking loudly and construction works during daytime, noise nuisance generated from people and vehicle delivery and glare nuisance caused by spot light along Old Bailey Street at night time was received by Gammon Construction Limited (GCL). The contractor has implemented mitigation measures to avoid noise and glare nuisance on 3 March 2012, including reminding the workers to lower their voice, providing acoustic mat to the demolition works and switching off the spot light automatically near the entrance of gate at Old Bailey Street after 8:00 pm.

On 7 March, an adjacent resident complained about the noise nuisance from construction work since the morning time. Contractor implemented further mitigation measures to minimise the nuisance by providing acoustic mat to demolition works and installing a silencer to the breaker on 8 March 2012.

On 22 March, Hong Kong Jockey Club received a complaint from Savills Residence Limited about noise nuisance starting in the early morning at 8:00 am. Contractor was suggested to provide acoustic mat and silencer to the handheld mechanical equipment, adopt a quieter demolition method, enclose the future piling works and conduct heavy/noisy construction works after 8:30 am.

On 28 March 2012, GCL received a complaint about noise nuisance from demolition works within the Project Site. No exceedance of noise criteria was

recorded during noise monitoring one day before the complaint received. Contractor was suggested to provide acoustic mat and silencer to the handheld mechanical equipment to minimise the noise nuisance to the adjacent users. The complaint investigation forms are presented in *Annex K*.

7.4 SUMMARY OF ENVIRONMENTAL SUMMONS AND SUCCESSFUL PROSECUTION

No summons was received during the reporting period.

8.1 KEY ISSUES FOR THE COMING MONTH

Works to be undertaken for the coming monitoring period are summarised in *Table 8.1.*

Table 8.1 Construction Works to be Undertaken in the Coming Month

Work to be taken

- Trial pit excavation
- Demolition works (Phase 2)
- Trial piling works and preservation by record

Potential environmental impacts arising from the above construction activities are mainly associated with dust, construction noise, site runoff and waste management.

8.2 MONITORING SCHEDULE FOR THE NEXT MONTH

The tentative schedule of noise monitoring for the next reporting period is presented in *Annex D*.

8.3 CONSTRUCTION PROGRAMME FOR THE NEXT MONTH

The most updated construction programme for the Project is presented in *Annex I*.

9 CONCLUSIONS

The *Environmental Monitoring and Audit (EM&A) Report* presents the EM&A works undertaken during the period from 1 March to 31 March 2012 in accordance with EM&A Manual and the requirement under EP-408/2011/B.

No exceedance of the Action and Limit Levels of construction noise was recorded at designated monitoring stations during the reporting period.

No exceedance of the Alert, Alarm and Action Levels of vibration was recorded during the reporting period.

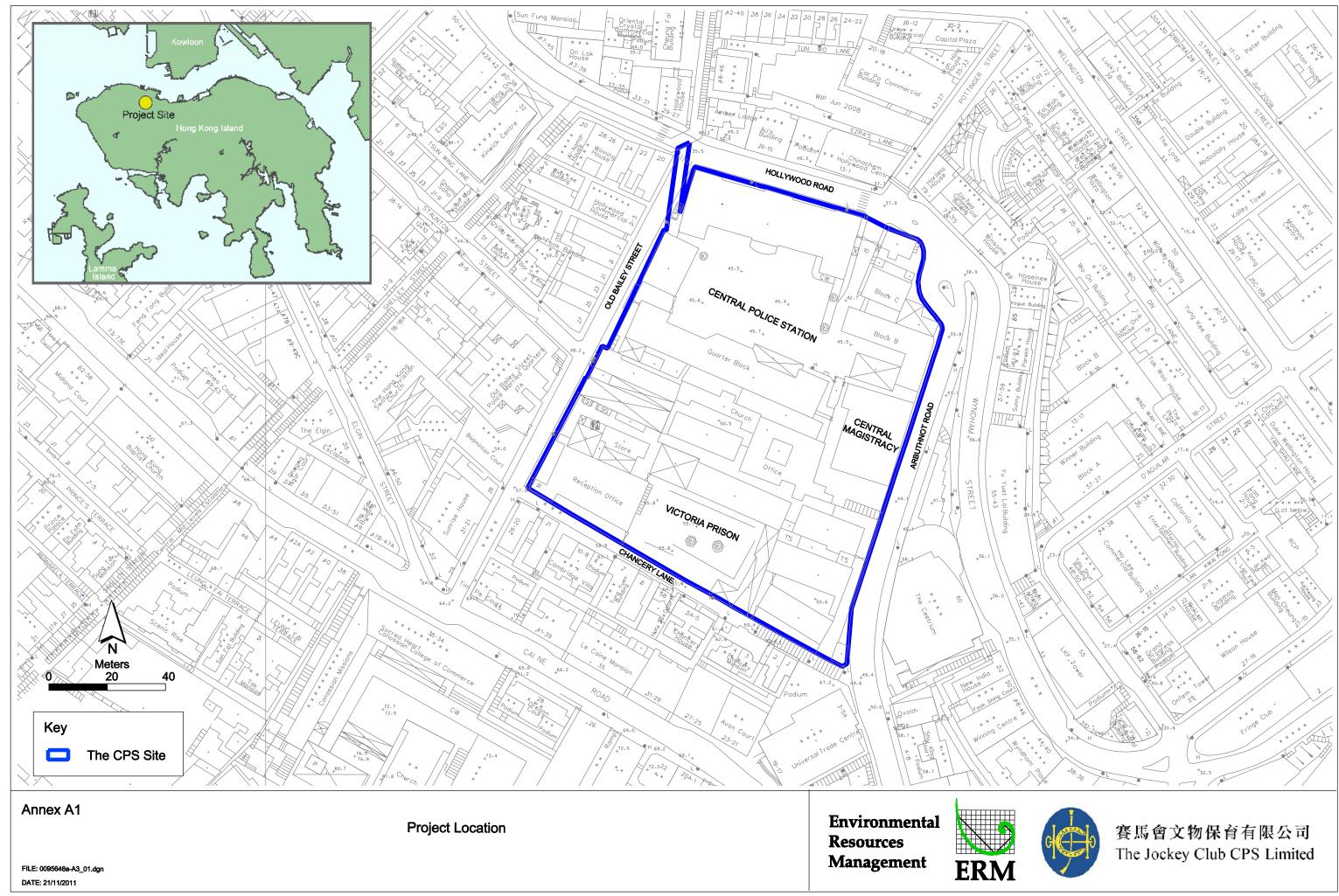
No non-compliance event was recorded during the reporting period.

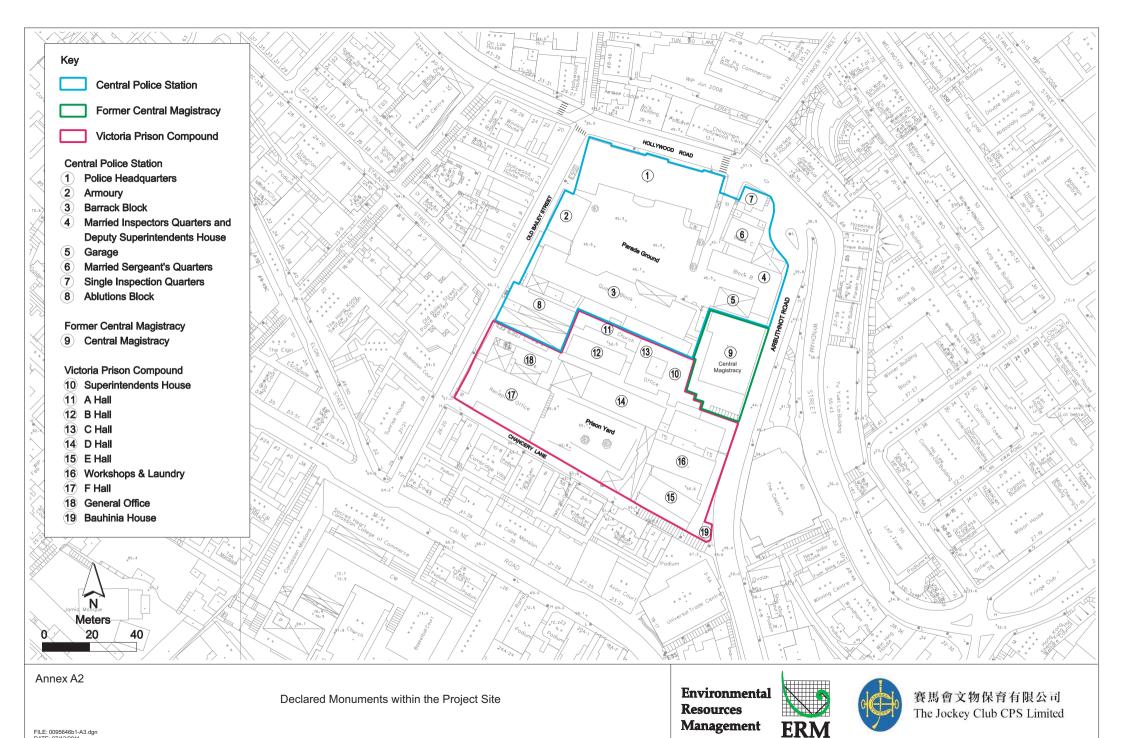
There were four complaints received during the reporting period.

No summon/prosecution was received during the reporting period.

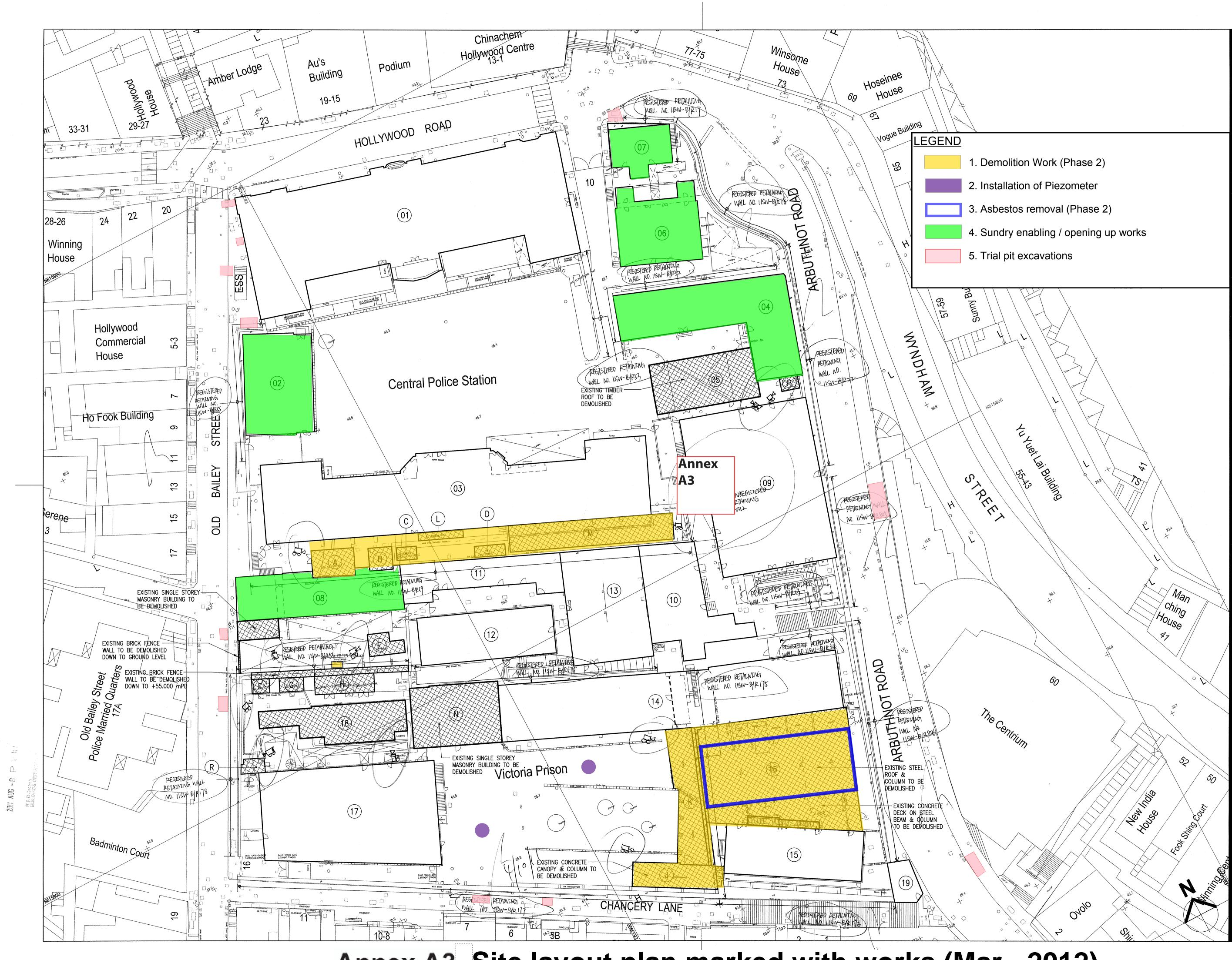
The ET will keep track on the EM&A programme to ensure compliance of environmental requirements and the proper implementation of all necessary mitigation measures. Annex A

Locations of Works Areas and the Surroundings





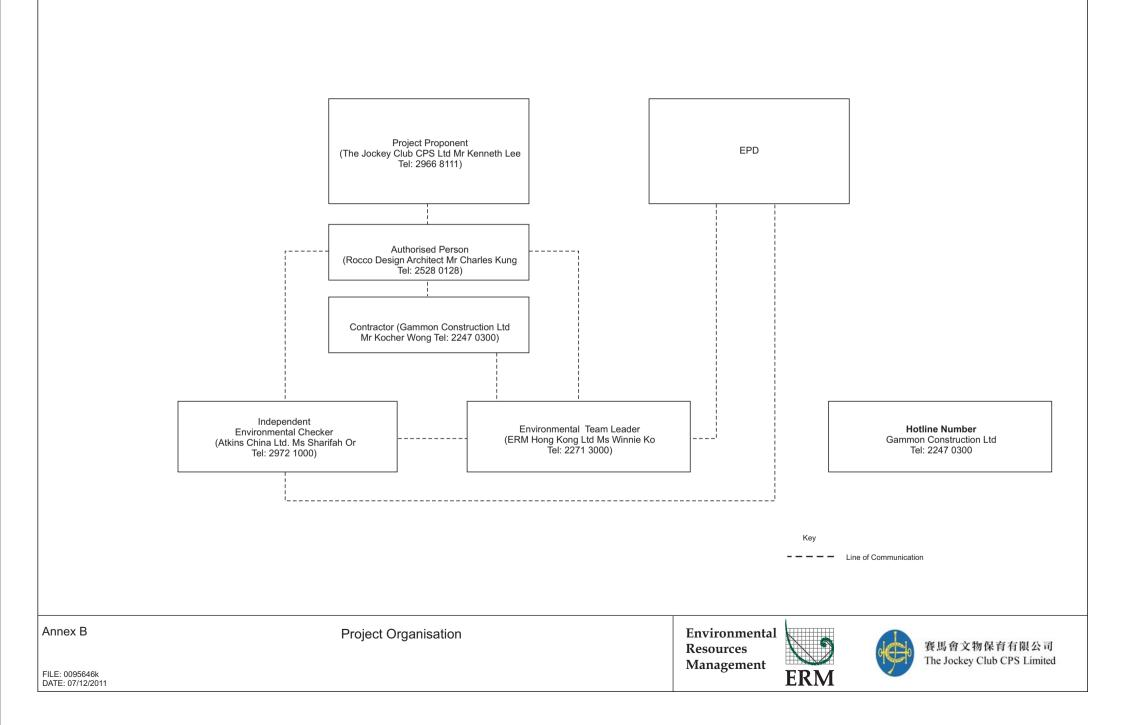
FILE: 0095646b1-A3.dgn DATE: 07/12/2011



Annex A3 Site layout plan marked with works (Mar - 2012)

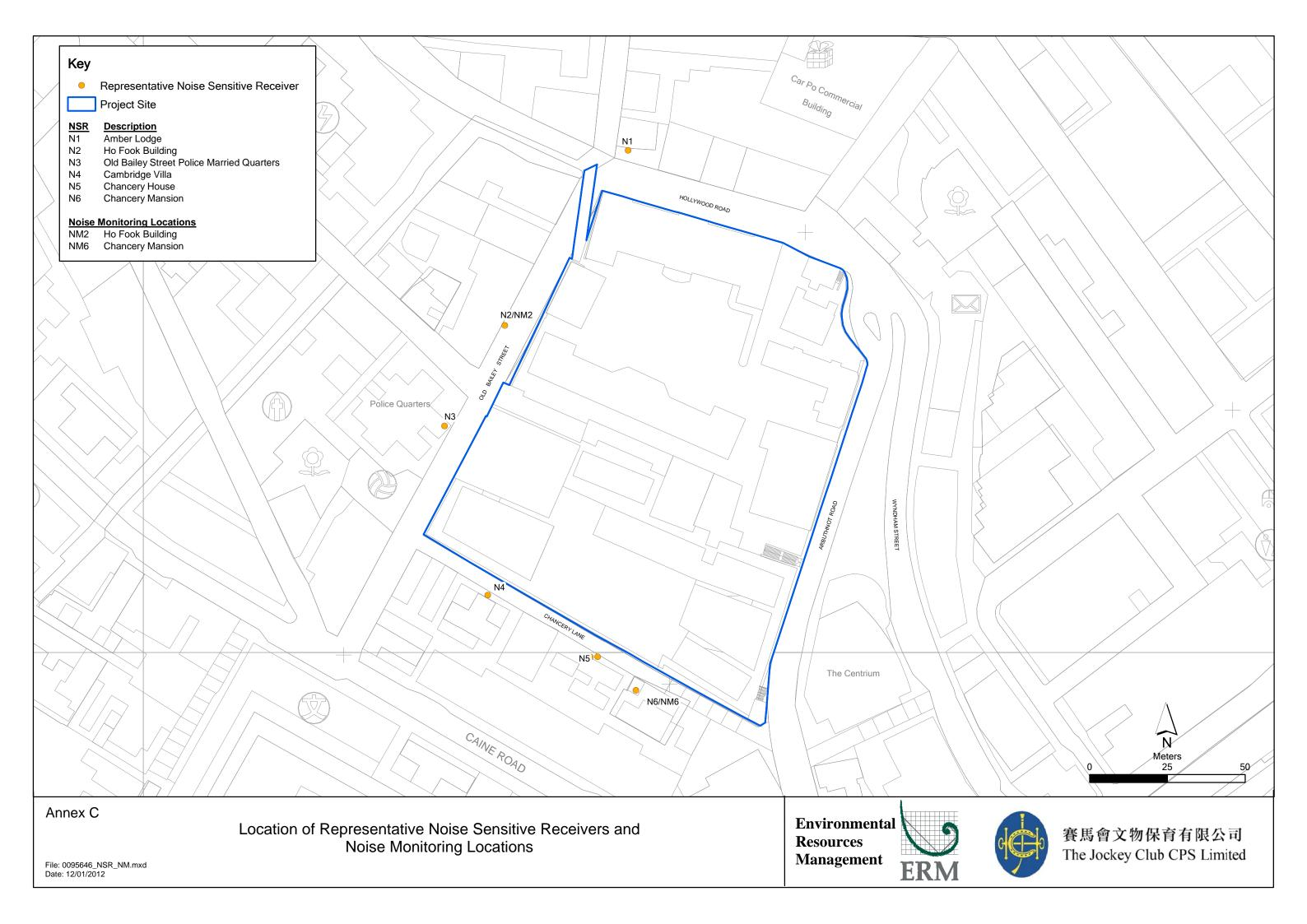
Annex B

Project Organization Chart and Contact Detail



Annex C

Locations of Noise Monitoring Stations and Noise Sensitive Receivers



Annex D

Monitoring Schedule of the Reporting Period and Next Month

Central Police Station Compound Coservation and Revitalisation (Ho Fook Building - NM2 & Chancery Mansion - NM6) Monitoring Schedule for Next Reporting Month - March 2012

Sunday	Monday	Tuesday	Wednesday	Thursday	Friday	Saturday
				1-Mar	2-Mar	3-Mar
						Noise Monitoring at NM2 & NM6
4-Mar	5-Mar	6-Mar	7-Mar	8-Mar	9-Mar	10-Mar
					Noise Monitoring at NM2 & NM6	
11-Mar	12-Mar	13-Mar	14-Mar	15-Mar	16-Mar	17-Mar
				Noise Monitoring at NM2 & NM6		
18-Mar	19-Mar	20-Mar	21-Mar	22-Mar	23-Mar	24-Mar
			Noise Monitoring at NM2 & NM6			
25-Mar	26-Mar	27-Mar	28-Mar	29-Mar	30-Mar	31-Mar
		Noise Monitoring at NM2 & NM6				

Central Police Station Compound Coservation and Revitalisation (Ho Fook Building - NM2 & Chancery Mansion - NM6) Monitoring Schedule for Next Reporting Month - April 2012

Sunday	Monday	Tuesday	Wednesday	Thursday	Friday	Saturday
1-Apr	2-Apr	3-Apr	4-Apr	5-Apr	6-Apr	7-Apr
	Noise Monitoring at NM2 & NM6					
8-Apr	9-Apr	10-Apr	11-Apr	12-Apr	13-Apr	14-Apr
		Noise Monitoring at NM2 & NM6				
15-Apr	16-Apr	17-Apr	18-Apr	19-Apr	20-Apr	21-Apr
	Noise Monitoring at NM2 & NM6					Noise Monitoring at NM2 & NM6
22-Apr	23-Apr	24-Apr	25-Apr	26-Apr	27-Apr	28-Apr
					Noise Monitoring at NM2 & NM6	
29-Apr	30-Apr					

Annex E

Calibration Reports for Calibrators and Sound Level Meters



Certificate No. : C113870

Certificate of Calibration

This is to certify that the equipment

Description : Sound Level Calibrator Manufacturer : Rion Model No. : NC-73 Serial No. : 10997142

has been calibrated for the specific items and ranges. The results are shown in the Calibration Report No. C113870.

The equipment is supplied by

Co. Name : Envirotech Services Co.

Address : Shop 6, G/F., Casio Mansion, 209 Shaukeiwan Road, Hong Kong

Date of Issue : 11 July 2011

Certified by : HC Chan

The test equipment used for calibration are traceable to the National Standards as specified in this report. This report shall not be reproduced except in full and with prior written approval from this laboratory.

Calibration and Testing Laboratory of Sun Creation Engineering Limited

c/o 4/F. Tsing Shan Wan Exchange Building, 1 Hing On Lane, Tuen Mun, New Territories, Hong Kong Tel: 2927 2606 Fax: 2744 8986 E-mail: callab@suncreation.com Website: www.suncreation.com



Report No. : C113870

Calibration Report

ITEM TESTED

DESCRIPTION	:	Sound Level Calibrator
MANUFACTURER	:	Rion
MODEL NO.	:	NC-73
SERIAL NO.	:	10997142

TEST CONDITIONS

AMBIENT TEMPERATURE: $(23 \pm 2)^{\circ}C$ LINE VOLTAGE:---

TEST SPECIFICATIONS

Calibration

DATE OF TEST : 11 July 2011

JOB NO. : IC11-1713

RELATIVE HUMIDITY : $(55 \pm 20)\%$

TEST RESULTS

The results apply to the particular unit-under-test only. All results are within manufacturer's specification. The results are detailed in the subsequent page(s).

The test equipment used for calibration are traceable to National Standards via :

- The Government of The Hong Kong Special Administrative Region Standard & Calibration Laboratory
- The Bruel & Kjaer Calibration Laboratory, Denmark
- Rohde & Schwarz Laboratory, Germany
- Fluke Everett Service Center, USA
- Agilent Technologies, USA

Tested by : KC Lee

Date : 11 July 2011

The test equipment used for calibration are traceable to the National Standards as specified in this report. This report shall not be reproduced except in full and with prior written approval from this laboratory.

Calibration and Testing Laboratory of Sun Creation Engineering Limited

c/o4/F, Tsing Shan Wan Exchange Building, 1 Hing On Lane, Tuen Mun, New Territories, Hong KongTel: 2927 2606Fax: 2744 8986E-mail: callab@suncreation.comWebsite: www.suncreation.com



輝創工程有限公司

Sun Creation Engineering Limited Calibration and Testing Laboratory

Report No. : C113870

Calibration Report

- 1. The unit-under-test (UUT) was allowed to stabilize in the laboratory for over 24 hours before the commencement of the test.
- 2. The results presented are the mean of 3 measurements at each calibration point.
- 3. Test equipment :

Equipment IDDescriptionCertificate No.TST150AMeasuring AmplifierC101008CL130Universal CounterC113350CL281Multifunction Acoustic CalibratorC1006860

- 4. Test procedure : MA100N.
- 5. Results :
- 5.1 Sound Level Accuracy
- 5.1.1 Before Adjustment

UUT	Measured Value	Mfr's Spec.	Uncertainty of Measured Value
Nominal Value	(dB)	(dB)	(dB)
94 dB, 1 kHz	94.3	± 0.5	± 0.2

5.1.2 After Adjustment

UUT	Measured Value	Mfr's Spec.	Uncertainty of Measured Value
Nominal Value	(dB)	(dB)	(dB)
94 dB, 1 kHz	94.0	± 0.5	± 0.2

5.2 Frequency Accuracy

5.2.1 Before Adjustment

UUT Nominal Value	Measured Value	Mfr's	Uncertainty of Measured Value	
(kHz)	(kHz)	Spec.	(Hz)	
1	0.991	1 kHz ± 2 %	± 1	

5.2.2 After Adjustment

UUT Nominal Value	Measured Value	Mfr's	Uncertainty of Measured Value	
(kHz)	(kHz)	Spec.	(Hz)	
1	0.991	1 kHz ± 2 %	± 1	

The test equipment used for calibration are traceable to the National Standards as specified in this report. This report shall not be reproduced except in full and with prior written approval from this laboratory.

Calibration and Testing Laboratory of Sun Creation Engineering Limited



輝創工程有限公司

Sun Creation Engineering Limited Calibration and Testing Laboratory

Report No. : C113870

Calibration Report

Remark : - The uncertainties are for a confidence probability of not less than 95 %.

Note :

The values given in this Calibration Report only relate to the values measured at the time of the test and any uncertainties quoted will not include allowance for the equipment long term drift, variations with environment changes, vibration and shock during transportation, overloading, mis-handling, or the capability of any other laboratory to repeat the measurement. Sun Creation Engineering Limited shall not be liable for any loss or damage resulting from the use of the equipment.

The test equipment used for calibration are traceable to the National Standards as specified in this report. This report shall not be reproduced except in full and with prior written approval from this laboratory.

Calibration and Testing Laboratory of Sun Creation Engineering Limited



3-20-41 Higashimotomachi Kokubunji Tokyo 185-8533 Phone:042(359)7888, Facsimile:042(359)7442

Certificate of Calibration

Name	•	Precision so	und level meter
Model	:	NL-52 (NX-42EX	S/No. : 00710259 installed)
Microphone	:	UC-59	S/No. : 02695
Preamplifier	:	NH-25	S/No. : 10253
Date of Calibration	•	September,	20, 2011

We hereby certify that the above product was tested and calibrated according to the prescribed Rion procedures, and that it fulfills specification requirements.

The measuring equipment and reference devices used for testing and calibrating this unit are managed under the Rion traceability system and are traceable according to official Japanese standards and official standards of countries belonging to the International Committee of Weights and Measures.



Annex F

Event / Action Plans for Noise

Annex F Event and Action Plan for Noise

Event				Ac	tion				
	En	vironmental Team (ET)	Independent Environmental Checker (IEC)		A	Authorised Person (AP)		Contractor	
Action Level	1. 2. 3. 4. 5.	Notify IEC and Contractor; Carry out investigation; Report the results of investigation to the IEC, AP and Contractor; Discuss with the Contractor and formulate remedial measures; Increase monitoring frequency to check mitigation effectiveness.	 1. 2. 3. 	Review the analysed results submitted by the ET; Review the proposed remedial measures by the Contractor and advise the AP accordingly; Supervise the implementation of remedial measures.	 1. 2. 3. 4. 	Confirm receipt of notification of failure in writing; Notify Contractor; Require Contractor to proposed remedial measures for the analysed noise problem; Ensure remedial measures are properly implemented.	1. 2.	Submit noise mitigation proposals to IEC; Implement noise mitigation proposals.	
Limit Level	 1. 2. 3. 4. 5. 6. 7. 8. 	Identify source; Inform IEC and AP; Repeat measurements to confirm findings; Increase monitoring frequency; Carry out analysis of Contractor's working procedures to determine possible mitigation to be implemented; Inform IEC, AP and EPD the causes and actions taken for the exceedances; Assess effectiveness of Contractor's remedial actions and keep IEC, EPD and AP informed of the results; If exceedance stops, cease additional monitoring.		Discuss amongst AP, ET, and Contractor on the potential remedial actions; Review Contractors remedial actions whenever necessary to assure their effectiveness and advise the AP accordingly; Supervise the implementation of remedial measures.	 1. 2. 3. 4. 5. 	Confirm receipt of notification of failure in writing; Notify Contractor; Require Contractor to propose remedial measures for the analysed noise problem; Ensure remedial measures properly implemented; If exceedance continues, consider what portion of the work is responsible and instruct the Contractor to stop that portion of work until the exceedance is abated.	 1. 2. 3. 4. 5. 	Take immediate action to avoid further exceedance; Submit proposals for remedial actions to IEC within 3 working days of notification; Implement the agreed proposals; Resubmit proposals if problem still not under control; Stop the relevant portion of works as determined by the AP until the exceedance is abated.	

Annex G

Summary of Implementation Status

Annex G Implementation Schedule for Environmental Protection Measures

EIA Ref.	EM&A Ref.	Recommended Mitigation Measures	Location	When to Implement the Measure	Status
Cultur	al Heritag	ge			
S3.9.1	S3.2.6	Subject to the outcome of the archaeological investigation, if archaeological deposits are identified to be impacted by the proposed development, appropriate mitigation measures will be recommended and agreed with AMO.	To be advised	During detailed design and construction	√
S3.9.2	S3.3.1	<u>Vibration Monitoring</u> A baseline condition survey and baseline vibration impact will be conducted by a specialist for the approval of AMO and Buildings Department prior to commencement of the construction works to define the vibration control limits and recommend a vibration monitoring proposal for the concerned historic buildings and structures in and outside CPS for AMO's prior approval before commencement of the construction works.	Historic buildings and structures in CPS, the granite walls at Old Bailey Street and the proposed Grade 3 historic building (No. 20 Hollywood Road)	During detailed design and construction	√
53.9.2	53.3.3	<u>Compliance of the Approved Measures and Auditing</u> Staff training by an experience building conservation expert or relevant competent person(s) in the environmental team of the project should be provided to the on-site staffs, contractors, sub-contractors and workers of the project before commencement of works to ensure their full understanding of the approved protection schedule, restoration proposal and work methodologies related to cultural heritage, and their respective responsibilities in the implementation of the environmental protection measures. Regular site audit for cultural heritage should be carried out in the construction phase by an experience building conservation expert in the environmental team ("the Heritage Checker") to investigate the site	Whole site	Prior to and during construction	
		practice of the contractors and workers and their compliance of the approved work methodologies with respect of conservation works, mitigations for cultural heritage and any related works. A detailed proposal of the regular audit such as methodology (e.g. performance			

EIA Ref.	EM&A Ref.	Recommended Mitigation Measures	Location	When to Implement the Measure	Status
		and monitoring indicators, control tools, frequency of the audit, etc.) and the conservation professionals to be engaged should be agreed with AMO prior to work commencement.			
		The Heritage Checker shall also attend the regular site meetings with AMO and report the compliance and effectiveness of the mitigation measures for cultural heritage.			
53.9.3	S3.3.4	<u>Archival Recording</u> An archival recording should be conducted to provide a detailed reference for the update of the Conservation Management Plan and inventory of historical features of the monuments, the preparation of as- built drawings showing the condition of the historic buildings and structures after the completion of the construction works. These archival records will be a reference source for future maintenance of the character defining elements, conservation of the monuments, interpretation and conservation education of the Site. The archival recording shall include but not limit to the video and photographic recording on the detailed process of the repair trials for different kinds of historical features, conservation works of character defining elements and historic fabrics of the monuments, and a written records of any new changes to the detailed design made in the construction phase illustrate with photos and drawings. A full set of the archives records (including both hard and soft copies) should be submitted to the AMO for approval after the work completion for record purpose. Any new findings related to the conservation of built heritage in the Site identified during the detailed design stage and construction phases shall be properly recorded in details for notification to the AMO and update of the Conservation Management Plan.	Whole Site	During detailed design, construction and prior to operation	N/A – Archival recording will be conducted at later stage.
S3.7.3	-	<u>General Construction Methods</u> Prior to the commencement of the modification/refurbishment works at an existing building or structure (e.g. masonry walls near the Old Bailey Wing), a site survey will be carried out by the design team, and all building dimensions and levels of the building/structure shown will be checked and confirmed by the contractor. Non-percussive piling	Whole site	During construction	\checkmark

	EM&A Ref.	Recommended Mitigation Measures	Location	When to Implement the Measure	Status
S3.7.1 & 3.7.2	-	methods will be adopted for the construction of the foundation for the new buildings. Protective and precaution measures to the existing buildings and structure adjacent to the work area (including the proposed Grade 3 historic building (No. 20 Hollywood road) and the granite boundary walls between the Ablutions Block of the police station (building no. 08) and the General Office of the prison area (building no. 18) which is adjacent to the new construction of the Old Bailey Wing and for an old granite walls at Old Bailey Street within 15m from the new construction) shall be provided to avoid damage to the existing features and to safeguard the structural integrity during the course of construction. Small scale handheld pneumatic tools with minimal vibration impact to the existing buildings/ structures are selected so as to have a better logistic and handling at the existing buildings and structures, which usually have only narrow working areas. In cases of the local demolition of structural elements, demountable platforms will be erected to temporarily support the affected area and divert the loading from above to avoid instability and create excessive cracking and settlement of the building/structure. Implementation and update of the Conservation Management Plan (CMP). Any new findings related to the conservation of the built heritage in the site identified during the detailed design and construction stage shall be properly recorded in details for the notification to the AMO and update in the CMP. After the construction, a cartographic and photographic recording on the restored historic buildings, historic features and the site shall be conducted and the following records shall be included into the CMP as appendices for updating and record purpose: • one set of measured drawings and photographic records showing the as-built condition of historic buildings and structures; and • an updated inventory list of the historic features together with the cross referenced location plans and photo records. One set of upd	Whole site	During detailed design, construction, post- construction and operation	√ - CMP was implemented during the the reporting month. There were no updates for the CMP.

EIA Ref.	EM&A Ref.	Recommended Mitigation Measures	Location	When to Implement the Measure	Status
Landsca	ipe & Visi	ıal			
S4.7.27	-	In-situ Tree Protection - Cordon Zone (CZ)	Whole site	During construction	\checkmark
		Cordon off each tree along its drip line (below the crown) with a chain- link fencing of 2.5 m height with padlocked gate, allowing limited access to area only to authorized persons. The base of the perimeter fence will be sealed up to 30 cm height to ensure that no construction drainage water will enter. If grouting is to be conducted less than 5 m from the edge of the CZ, a waterproof membrane will be installed below the ground to a depth of 1.5 m on the outer edge of the CZ to prevent the subsurface lateral movement of contaminated construction wastewater from intruding the soil inside the CZ.			
S4.7.2	-	In-situ Tree Protection - Advanced & Phased Root Pruning	Whole site	During construction	\checkmark
		All edges of the CZ that will be affected by excavation will undergo root pruning by a trained arborist or horticulturist, in advance of the earth work. The entire affected length of the CZ, plus 3 m additional length at both ends, shall be designated as the root pruning segment (RPS). The require trench will be opened manually in the RPS, be 1.5 m deep and 1 m wide, and closed on the same day after pruning with a good soil mix. All roots with a diameter >20 mm encountered in the course of trench opening shall be cut flushed with the inner wall of the trench. If the RPS exceeds one-quarter of the CZ circumference, the root pruning should be conducted in two stages. Each phase will tackle half of the RPS length. After the first phase, the tree will be allowed to recuperate for not less than four months before the second phase root pruning is conducted. The RPS shall be protected by sheet piles along the outer edge. The rig that installs the piles and the associated operations shall not intrude into the CZ or injure the protected tree.			
S4.7.2	-	In-situ Tree Protection - Foliage cleansing system	Whole site	During construction	\checkmark
		A sprinkler cleansing system will be installed either in the crown of the tree or at a suitable location on an adjacent building to provide the			

EIA Ref.	EM&A Ref.	Recommended Mitigation Measures	Location	When to Implement the Measure	Status
		means to wash the foliage of the accumulated dust when necessary, particularly in the dry season.			
S4.7.2	S4	In-situ Tree Protection - Monthly inspection	Whole site	During construction	\checkmark
		Monthly inspection of affected trees by an experienced and appropriately trained arborist or horticulturist using Form 1 – Tree Group Inspection Form and Form 2 – Tree Risk Assessment Form developed by Development Bureau (<i>http://www.trees.gov.hk/en/doc/TRAGuideline_July2010version_combine.pdf</i>) or a form designed by a tree expert and approved by Tree Management Office. All irregularities that deviate from the recommended tree protection measures, or could impose deleterious impacts on the protected trees, must be reported to the authorized person or the tree expert within two days.			
S4.7.2	-	<u>Light Control</u> Control of night-time lighting shall be implemented to minimise impact to adjacent VSRs.	Whole site	During construction and operation	<>
S4.7.2	S4	<u>Compensatory Tree Planting</u> A new planting site has been identified for compensatory tree planting in the Parade Ground. The planting is to compensate for felling of T10. The existing tree site will be enlarged to become a wide tree strip to accommodate at least six trees. The entire strip of land that accommodates T1 to T4 should be revamped to improve the soil condition for future tree growth. The new tree strip should be 4 m wide and covered by porous unit pavers to permit the entry of rain and irrigation water and air exchange between the soil and the atmosphere. The unit pavers should be supported by small columns to create a vault-like structure so as to avoid compaction of the underlying soil due to pedestrian trampling. The unit pavers will be movable to provide access to the soil underneath so that fertilizers and conditioners could be added on a	At identified compensatory tree planting location at the Parade Ground	During detailed design and construction	N/A – Compensatory Tree Planting will be conducted at later stage.

EIA Ref.	EM&A Ref.	Recommended Mitigation Measures	Location	When to Implement the Measure	Status
		regular basis. The air conditioner unit currently located near the proposed planting site should also be removed. This new tree planting site should also be provided with proper irrigation. Pursuant to the "Environment, Transport and Works Bureau Technical Circular (Works) No. 3/2006 Tree Preservation", the compensation ratio should preferably be 1:1 according to trunk girth. T10 has a DBH of 20 cm (<i>Table 4.3</i>), and it is proposed that six trees of heavy standard size be planted, each with a DBH of around 10 cm and root balls of not less than 0.75 m diameter and			
		0.75 m depth,. Since the aggregate DBH of the new trees would be 60 cm, the rate of compensation is equivalent to three times the DBH of T10, far beyond the requirements			
		The six replacement trees should be planted in the new tree strip in two staggered rows, maximising distance between each tree to avoid mutual interference in the future. It is recommended that the species selected should have a small final dimension of less than 10 m height given the proximity to built structures such as the retaining wall and buildings. Two each of the outstanding and related flowering tree species connected to local natural history are suggested::			
		 Bauhinia 'Blakeana' a native evergreen species with deep mauve flowers and an exceptionally long flowering period from late autumn to early spring. 			
		 Bauhinia purpure, a native evergreen with lighter purple flowers from late autumn to early winter. 			
		 Bauhinia variegata, an exotic deciduous species, with pale pinkish flowers in spring to early summer often when the tree has little or no leaves. 			
S4.7.2	S4	<u>Vertical Greening</u> Within the limitations of the conservation of the CPS character, greening of vertical structures should be provided where possible.	Inner Southern Wall	During detailed design and construction	N/A – No vertical greening was conducted during the reporting month.
		As such it is recommended that the inner southern wall of the Site be planted as a green wall. The plantings should be inserted in between			

EIA Ref.	EM&A Ref.	Recommended Mitigation Measures	Location	When to Implement the Measure	Status
		each of the large protruding piers and an offset be made from both the top and bottom edge so that old and new are equally visible. An independent frame should be strategically positioned in order to ensure minimal disturbance to the original wall, and provide the main structural support and planting surface for the green wall. The frame on to which the new green will be planted should contain its own irrigation system so that moisture for the plants will remain mainly on the planting surface and not the exiting wall behind. The planting chosen should be appropriate to the Hong Kong climate, requiring relatively little maintenance to sustain the quality of both plants and wall.			
S4.7.2	-	<i>New Custom Paving</i> New, Porous, Patterned, High Quality, Concrete Custom Pavers should replace most of the existing paving in the open spaces.	Whole site	During detailed design and construction	N/A – No custom paving was conducted during the reporting month.
S4.7.2	S4	<u>In-situ Tree Protection - Quarterly inspection</u> Quarterly Inspection of affected and newly planted trees by an experienced and appropriately trained arborist or horticulturist using Form 1 – Tree Group Inspection Form and Form 2 – Tree Risk Assessment Form developed by Development Bureau (<i>http://www.trees.gov.hk/en/doc/TRAGuideline_July2010version_combine.pdf</i>) or a form designed by a tree expert and approved by Tree Management Office for a period of 12 months after construction.	Whole site	During post construction and operation	N/A – The quarterly inspection will be conducted at later stage.
Noise		*	L		
<i>S5.9</i>	-	 The following site practices should be followed during the construction of the Project: Only well-maintained plant will be operated on-site and plant will be serviced regularly during the construction phase; Silencers or mufflers on construction equipment will be utilised and will be properly maintained during the construction phase; Mobile plant, if any, will be sited as far away from NSRs as 	Whole Site	During construction	N/A – Not observed.

EIA Ref.	EM&A Ref.	Recommended Mitigation Measures	Location	When to Implement the Measure	Status
		 possible; Machines and plant (such as trucks) that may be in intermittent use will be shut down between work periods or will be throttled down to a minimum; Plant known to emit noise strongly in one direction will, wherever possible, be orientated so that the noise is directed away from the nearby NSRs; and Material stockpiles and other structures will be effectively utilised, wherever practicable, in screening noise from on-site construction activities. 			
<i>S5.9</i>	-	Noise insulating sheet would be adopted for certain PME (eg drill rig, excavator for demolition of existing structures, etc). The noise insulating sheet should be deployed such that there would be no opening or gaps on the joints.	Whole Site	During construction	<>
<i>S5.9</i>	-	Use temporary noise barriers to mitigate the noise impact arising from the construction works, particularly for low-rise NSRs. Movable noise barriers of 3 m in height with skid footing should be used and located within a few metres of stationary plant and mobile plant such that the line of sight to the NSR is blocked by the barriers. The length of the barrier should be at least five times greater than its height. The noise barrier material should have a superficial surface density of at least 7 kg m ⁻² and have no openings or gaps.	Whole Site	During construction	N/A – Not observed.
<i>S5.9</i>	-	Use quiet PME as far as practicable to mitigate the construction noise impact.	Whole Site	During construction	\checkmark
<i>S5.9</i>	-	Scheduling of construction activities with identified grouping of PMEs.	Whole Site	During construction	\checkmark
S5.11	S5	Weekly noise monitoring will be undertaken at the representative NSRs N2 Ho Fook Building and N5 Chancery House. Monthly site audits will be conducted to ensure that the recommended mitigation measures are properly implemented during the construction stage.	Whole Site	During construction	\checkmark
Air Qu	ality				
S6.8.1	-	Dust control measures stipulated in the <i>Air Pollution Control</i> (<i>Construction Dust</i>) <i>Regulation</i> will be implemented during the	Whole Site	During construction	\checkmark

EIA Ref.	EM&A Ref.	Recommended Mitigation Measures	Location	When to Implement the Measure	Status
		construction phase to control the potential fugitive dust emissions.			
S6.8.1	-	In particular: Temporary stockpiles of dusty materials will be either covered entirely by impervious sheets; placed in an area sheltered on the top and three sides; or sprayed with water to maintain the entire surface wet at all the time.	Whole Site	During construction	√
S6.8.1	-	Impervious sheet will be provided for skip hoist for material transport.	Whole Site	During construction	\checkmark
S6.8.1	-	Vehicle washing facilities will be provided at the designated vehicle exit points.	Whole Site	During construction	\checkmark
S6.8.1	-	Every vehicle will be washed to remove any dusty materials from its chassis and wheels immediately before leaving the worksite.	Whole Site	During construction	\checkmark
S6.8.1	-	Road sections between vehicle-wash areas and vehicular entrances will be paved.	Whole Site	During construction	\checkmark
S6.8.1	-	The load carried by the trucks will be covered entirely to ensure no dust emission from the vehicles.	Whole Site	During construction	1
S6.8.1	-	Hoarding of not less than 2.4m high from ground level will be provided along the Project Site boundary adjoining a road where the new buildings (Old Bailey Wing and Arbuthnot Wing) will be constructed.	Whole Site	During construction	√
S6.8.1	-	Stockpiles of more than 20 bags of cement, dry pulverised fuel ash and dusty construction materials will be covered entirely by impervious sheeting sheltered on top and 3-sides.	Whole Site	During construction	N/A – Not observed.
S6.8.1	-	An effective dust screen will be provided to enclose scaffolding, if required, from the ground floor level of building for construction of superstructure of the new buildings.	Whole Site	During construction	√

EIA Ref.	EM&A Ref.	Recommended Mitigation Measures	Location	When to Implement the Measure	Status	
S6.8.1	-	Impervious dust screen or sheeting will be implemented for demolition of structures and renovation of outer surfaces of structures that abuts or fronts open area accessible to the public to no less than 1m higher than the highest level of the structure being demolished.	Whole Site	During construction	\checkmark	
S6.8.1	-	The area at which demolition work takes place will be sprayed with water or dust suppression chemical immediately prior to, during and immediately after the demolition activity.	Area for Demolition Work	During construction	\checkmark	
S6.8.1	-	ULSD will be used for all construction plant on-site.	Whole Site	During construction	N/A – Not observed.	
S6.8.1	-	The engine of the construction equipment or trucks during idling will be switched off.	Whole Site	During construction	\checkmark	
S6.8.1	-	Site practices such as regular maintenance and checking of construction equipment deployed on-site will be conducted to avoid any black smoke emissions and to minimise gaseous emissions.	Whole Site	During construction	N/A – Not observed.	
S6.10	S3.2	Monthly environmental site audits to ensure that appropriate dust control measures are properly implemented and good construction site practices are adopted throughout the construction period.	Whole Site	During construction	~	
Water (Quality					
S7.6	-	Channels, earth bunds or sand bag barriers will be provided on site to direct stormwater to silt removal facilities. The design of silt removal facilities will make reference to the guidelines in <i>Appendix A1</i> of <i>ProPECC PN 1/94</i> . All drainage facilities and erosion and sediment control structures will be inspected on a regular basis and maintained to confirm proper and efficient operation at all times and particularly during rainstorms. Deposited silt and grit will be removed regularly.	Whole Site	During construction	<>	
S7.6	-	All drainage facilities and erosion and sediment control structures will be regularly inspected and maintained to ensure proper and efficient operation at all times and particularly following rainstorms. Deposited silt and grit will be removed regularly and disposed of.	Whole Site	During construction	N/A – Not observed.	

EIA Ref.	EM&A Ref.	Recommended Mitigation Measures	Location	When to Implement the Measure	Status
S7.6	-	Measures will be taken to reduce the ingress of stormwater into excavation areas. If the excavation of the concrete foundation is to be carried out in wet season, they will be dug and backfilled in short sections wherever practicable. Water pumped out from trenches or foundation excavations will be discharged into stormwater drains via silt removal facilities.	Whole Site	During construction	N/A – Not observed.
S7.6	-	Open stockpiles of excavated and demolition materials will be covered with tarpaulin or similar fabric during rainstorms. Measures will be taken to prevent the washing away of residues, chemicals or debris into any drainage system.	Whole Site	During construction	N/A – Not observed.
S7.6	-	Manholes (including newly constructed ones) will always be adequately covered and temporarily sealed so as to prevent silt, construction materials or debris being washed into the drainage system.	Whole Site	During construction	N/A – Not observed.
S7.6	-	Precautions will be taken when a rainstorm is imminent or forecasted, and actions to be taken during or after rainstorms are summarised in Appendix A2 of <i>ProPECC PN 1/94</i> . Particular attention will be paid to the control of silty surface runoff during storm events.	Whole Site	During construction	N/A – Not observed.
S7.6	-	All temporary and permanent drainage pipes and culverts provided to facilitate runoff discharge will be adequately designed for the controlled release of stormwater flows. All sediment traps will be regularly cleaned and maintained. The temporary diverted drainage will be reinstated to the original condition when the construction work has finished or the temporary diversion is no longer required.	Whole Site	During construction	N/A – Not observed.
S7.6	-	Vehicle and plant servicing areas, vehicle washing bays and lubrication bays will, as far as possible, be located within roofed areas. The drainage in these covered areas will be connected to foul sewers via a petrol interceptor.	Whole Site	During construction	N/A – Not observed.
S7.6	-	Oil leakage or spillage will be contained and cleaned up immediately. Waste oil will be collected and stored for recycling or disposal.	Whole Site	During construction	N/A – Not observed.
S7.6	-	Waste streams classifiable as chemical wastes will be properly stored, collected and treated.	Whole Site	During construction	\checkmark
S7.6	-	All fuel tanks and chemical storage areas will be provided with locks and be sited on paved areas.	Whole Site	During construction	\checkmark

EIA Ref.	EM&A Ref.	Recommended Mitigation Measures	Location	When to Implement the Measure	Status
S7.6	-	The storage areas will be surrounded by bunds with a capacity equal to 110% of the storage capacity of the largest tank to prevent spilled oil, fuel and chemicals from reaching the receiving waters.	Whole Site	During construction	\checkmark
S7.6	-	The Contractors will prepare guidelines and procedures for immediate clean-up actions following any spillages of oil, fuel or chemicals.	Whole Site	During construction	\checkmark
S7.6	-	Surface runoff from bunded areas will pass through oil/grease traps prior to discharge to the stormwater system	Whole Site	During construction	N/A – Not observed.
S7.6	-	The stomwater discharge from the site will be monitored as part of the routine monitoring under the WPCO licence, if applicable.	Whole Site	During construction	N/A – Not observed.
S7.6	-	The existing toilet facilities of the CPS will be available to the construction workforce. The sewage will be discharged to the public sewer.	Whole Site	During construction	\checkmark
S7.8	S5.2	Monthly site audits of the works areas will be carried out during the construction phase to monitor the environmental performance of the Project and to enable prompt actions to rectify any malpractice which may give rise to water pollution problem.	Whole Site	During construction	√ √
Waste .	Manageme	nt		·	
S8.5	S6.3.1 & Table 6.1	<u>General</u> The Contractor shall apply for and obtain all the necessary waste disposal permits or licences are obtained prior to the commencement of the construction works.	Whole Site	During construction	\checkmark
S8.5	-	<u>Management of Waste Disposal</u> The construction contractor will open a billing account with the EPD. Every construction waste or public fill load to be transferred to the Government waste disposal facilities such as public fill reception facilities, sorting facilities, landfills will require a valid "chit" which contains the information of the account holder to facilitate waste transaction recording and billing to the waste producer.	Whole Site	During construction	√

EIA Ref.	EM&A Ref.	Recommended Mitigation Measures	Location	When to Implement the Measure	Status
S8.5	S6.2	A trip-ticket system will also be established to monitor the disposal of construction waste at landfill and to control fly-tipping. The trip-ticket system will be included as one of the contractual requirements and implemented by the contractor.	Whole Site	During construction	\checkmark
S8.5	S6 & Table 6.1	A recording system for the amount of wastes generated/recycled and disposed of will be established during the construction phase.	Whole Site	During construction	\checkmark
S8.5	S6.3	<u>Reduction of Construction Waste Generation</u> C&D material will be segregated on-site into public fill and construction waste and stored in different containers or skips to facilitate reuse of the public fill and proper disposal of the construction waste. Specific areas of the work site will be designated for such segregation and storage if immediate use is not practicable.	Whole Site	During construction	\checkmark
S8.5	S6	<u>Chemical Waste</u> The contractor will register as a chemical waste producer with the EPD.	Whole Site	During construction and operation	\checkmark
S8.5	S6	 Containers used for storage of chemical waste shall: Be suitable for the substance they are holding, resistant to corrosion, maintained in a good condition, and securely closed; Have a capacity of less than 450 L unless the specifications have been approved by the EPD; and Display a label in English and Chinese in accordance with instructions prescribed in <i>Schedule 2</i> of the <i>Regulations</i>. 	Whole Site	During construction and operation	\checkmark
S8.5	S6	 Storage areas for chemical waste shall: Be clearly labelled and used solely for the storage of chemical waste; Be enclosed on at least 3 sides; Have an impermeable floor and bunding, of capacity to accommodate 110% of the volume of the largest container or 20% by volume of the chemical waste stored in that area, whichever is the greatest; Have adequate ventilation; Be covered to prevent rainfall entering (water collected within the 	Whole Site	During construction and operation	√

EIA Ref.	EM&A Ref.	Recommended Mitigation Measures	Location	When to Implement the Measure	Status
		bund must be tested and disposed of as chemical waste, if necessary); andBe arranged so that incompatible materials are appropriately separated.			
S8.5	S6	A licensed contractor shall be employed to collect chemical waste for delivery to a licensed treatment facility.	Chemical Waste Treatment Centre at Tsing Yi	During construction and operation	N/A – Not observed.
S8.5	S6 & Table 6.1	<u>General Refuse</u> General refuse will be stored in enclosed bins separately from construction and chemical wastes. The general refuse will be delivered to the transfer station, separately from construction and chemical wastes, on a daily basis to reduce odour, pest and litter impacts.	Whole site	During construction	\checkmark
S8.5	S6	Recycling bins will be provided at strategic locations to facilitate recovery of aluminium can and waste paper from the Site. Materials recovered will be sold for recycling.	Whole site	During construction and operation	\checkmark
S8.5	S6	<u>Staff Training</u> At the commencement of the construction works, training will be provided to workers on the concepts of site cleanliness and on appropriate waste management procedures, including waste reduction, reuse and recycling.	Whole site	Commence-ment of construction	\checkmark
S8.7	S6.1 & 6.3	Monthly audits of the waste management practices will be carried out during the construction phases to determine if wastes are being managed in accordance with the recommended good site practices. The audits will examine all aspects of waste management including waste generation, storage, recycling, transport and disposal.	Whole site	During construction	\checkmark

Remark:

- $\sqrt{}$ Compliance of Mitigation Measures
- <> Compliance of Mitigation but need improvement
- x Non-compliance of Mitigation Measures
- ▲ Non-compliance of Mitigation Measures but rectified by Gammon Construction Ltd
- Δ Deficiency of Mitigation Measures but rectified by Gammon Construction Ltd
- N/A Not Applicable in Reporting Period

Annex H

Noise Monitoring Results

Annex H Noise Monitoring Results

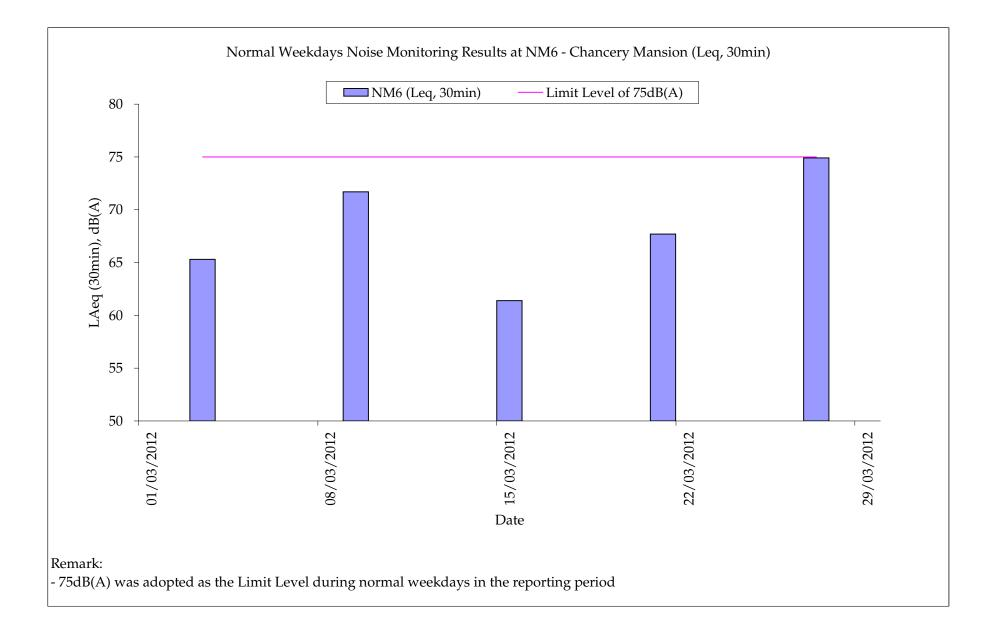
Daytime Noise Monitoring Results

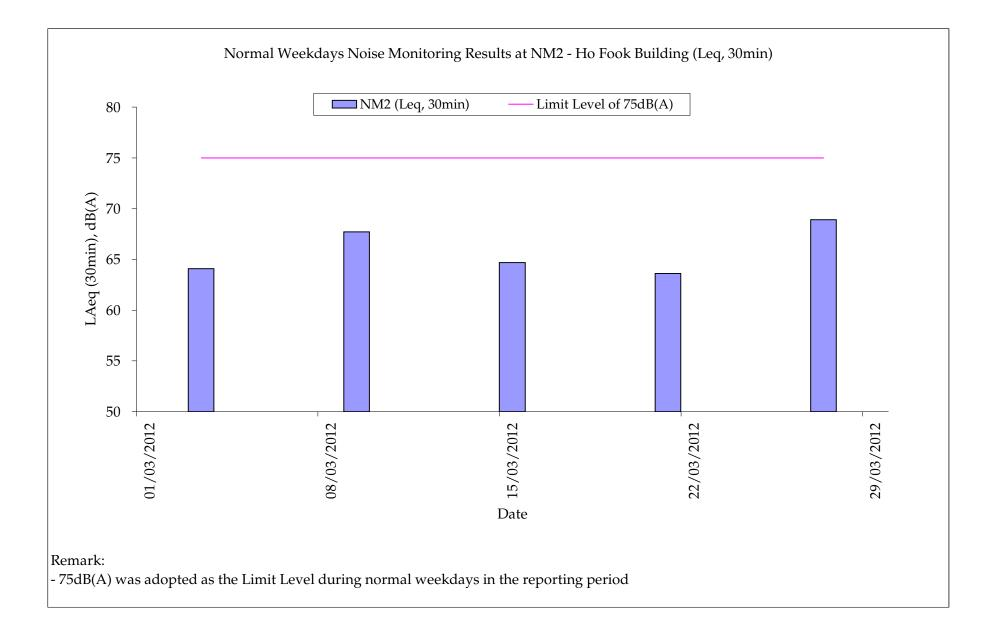
NM6 Chancery Mansion

Date	Start Time	End Time	Weather	Noise	level (dB(A)), 30 min	Major Construction Noise Source(s)	Other Noise Source(s)	Remarks	Wind Speed (m/s)	Noise Meter Model / ID	Calibrator Model / ID	Compliance
				Leq	L10	L90	Observed	Observed		((Y/N)
3-Mar-12	15:18	15:48	Cloudy	65.3	67.4	60.9	Compressor, breaker (within the project site)	-	-	0.5	RION - NL52 (S/N 00710259)	RION - NC73 (S/N 10997142)	Y
9-Mar-12	9:00	9:30	Cloudy	71.7	73.1	68.8	Compressor, breaker, lifting equipment (within the project site)	Traffic Noise	-	0.3	RION - NL52 (S/N 00710259)	RION - NC73 (S/N 10997142)	Y
15-Mar-12	9:00	9:30	Fine	61.4	62.7	59.8	Crane (within the project site)	Traffic Noise	-	0.3	RION - NL52 (S/N 00710259)	RION - NC73 (S/N 10997142)	Y
21-Mar-12	13:25	13:55	Fine	67.7	69.6	65.0	Lifting equipment, excavation (within the project site)	Traffic Noise	-	0.2	RION - NL52 (S/N 00710259)	RION - NC73 (S/N 10997142)	Y
27-Mar-12	11:24	11:54	Sunny	74.9	78.9	67.8	Breaker, lifting equipment (within the project site)	Traffic Noise	-	0.3	RION - NL52 (S/N 00710259)	RION - NC73 (S/N 10997142)	Y
			Min.	61.4						-			
			Max.	74.9									

NM2 Ho Fook Building

				Noise	level (dB(A)), 30 min	Major Construction	Other Noise		Wind Speed	Noise Meter	Calibrator	
Date	Start Time	End Time	Weather	Leq	L10	L90	Noise Source(s) Observed	Source(s) Observed	Remarks	(m/s)	Model / ID	Model / ID	Compliance (Y/N)
3-Mar-12	14:38	15:08	Cloudy	64.1	65.6	62.4	Compressor, breaker (within the project site)	Traffic Noise	-	0.5	RION- NL52 (S/N 00710259)	RION - NC73 (S/N 10997142)	Y
9-Mar-12	9:38	10:08	Cloudy	67.7	69.2	64.9	Compressor, breaker, lifting equipment (within the project site)	Traffic Noise	-	0.3	RION- NL52 (S/N 00710259)	RION - NC73 (S/N 10997142)	Y
15-Mar-12	10:46	11:16	Fine	64.7	66.1	61.5	Crane (within the project site)	Traffic Noise	-	0.3	RION- NL52 (S/N 00710259)	RION - NC73 (S/N 10997142)	Y
21-Mar-12	14:02	14:32	Fine	63.6	65.8	60.8	Lifting equipment, excavation (within the project site)	Traffic Noise	-	0.2	RION- NL52 (S/N 00710259)	RION - NC73 (S/N 10997142)	Y
27-Mar-12	10:44	11:14	Sunny	68.9	70.4	66.7	Breaker, lifting equipment (within the project site)	Traffic Noise	-	0.2	RION- NL52 (S/N 00710259)	RION - NC73 (S/N 10997142)	Y
			Min.	63.6									
			Max.	68.9									





Annex I

Construction Programme for the Project

Activity ID	Activity Description	Dur (Cal Days)	2011 2012 2013 2014 2014 2014 2014 2014 2014 2014 2014
NERAL	Description		
000110			
000110	Award of Management Contract	0	Award of Management Contract
000130	Contract Commencement Date Prepare Prelim Method Statement - Subm/Approval	0 53	Contract Commencement Date Prepare Prelim Method Statement - Subm/Approval
000510	PRECONSTRUCTION PERIOD	53	Prepare Prenin Method Statement - Ston/Approval
	MANAGEMENT CONTRACT PERIOD	1,096*	
000700	POST CONSTRUCTION PERIOD MANAGEMENT SERVICES	1,090	
	1	104	
STING BU	JILDING		
ASE 1		10	
080003	Preparation Work Before Construction	40	Preparation Work Before Construction
080005	Construction Work Commencement (24 Oct 2011)	0	Construction Work Commencement (24 Oct 2011)
	Block 8 - ABLUTIONS BLOCK	631*	
160010	Block 16 - WORKSHOP & LAUNDRY (Demolition Works)	109*	Block 16 - WORKSHOP & LAUNDRY (Demolition Works)
	Blk 18/14 annex/Bldg F/G/H/ (Demo Works)	50*	Bik 18/14 appex Big F/G/H/ (Demo Works)& hotice to EPD/LD
170010	Block 17 - F HALL (Advance / Enabling Works)	355*	Block 17 - F HALL (Advance / Enabling Works)
140010	Block 14 - D HALL (Advance / Enabling Works)	452*	Bjock 14 - D HALL (Advance / Enabling Works)
120010	Block 12 - B HALL	354*	Bipck 12 - B HALL
	Block 1 - POLICE HEADQUARTERS	453*	Block 1 - POLICE HEADQUARTERS
110010	Block 11 - A HALL	326*	Block 11 - A HALL
ASE 2			
030005	Block 3 - BARRACKS BLOCK	416*	
060005	Block 6 - DORMITORY BLOCK C	310*	
070005	Block 7 - DORMITORY BLOCK D	257*	
020005	Block 2 - ARMOURY & STORE	268*	Block 2 - ARMOURY & STORE
ASE 3			
150010	Block 15 - E HALL	357*	
090005	Block 9 - CENTRAL MAGISTRACY	319*	Block 9 - CENTRAL MAGISTRACY
100010	Block 10 - SUPERITENDENT HOUSE	352*	
130010	Block 13 - C HALL	352*	Biock 1/3 - C HALL
ASE 4	I		
140030	Block 14 - D HALL (Restoration Works)	264*	Block 14 - D HALL (Restoration Works)
040005	Block 4 - DORMITORY BLOCK A & B	273*	Block 4 - DORMITORY BLOCK A & B
	Block 19 - BAUHINIA HOUSE	168*	Block 19 - BAUHINIA HOUSE
	Block 17 - F HALL (Restoration Works)	198*	Block 17 - F HALL (Restoration Works)
	Block 5 (Demolition Only)	114*	Block 5 (Demolition Only)
ner Works			
253110	Roadworks	449*	Roadworks
251110	U/G Utilities / Drainage Works w/in CPS compound	329	U/G Utilities / Drainage Works w/in CPS compound
240010	Revetment of Walls (Tentative Period)	329	Revetment of Walls (Tentative Period)
	Ext Landscape incl trees/bench/green wall	135	
		135	
	INSPECTION / HANDOVER	10.11	
	Statutory Inspections / Handover	124*	Statutory Inspections / Handover
	RUCTION		
v Building			
W0010	NEW BUILDING - ARBUTHNOT WING	683*	
OB0010	NEW BUILDING - OLD BAILEY WING	723*	
OB0090	OBW - SPECIALIST FIT OUT WORKS	243*	OBW - SPECIALIST FIT OUT WORKS
AW0090	AW - SPECIALIST FIT OUT WORKS	145*	AW - SPECIALIST FIT OUT WORKS
Plantroo	m (at Lower Courtyard)		
	Lower courtyard basement	466*	Lower courtyard basement
vice Tunn			
220010	Proposed Service Trench	288*	
Irtyard Pa	· ·		
210010	Proposed courtyard passage incl work in Blk 3	381*	Proposed courtyard passage incl work in Blk 3
		301	
v Footbrid		0.05+	
230010	Proposed Footbridge (Tentative)	825*	Proposed Footbridge (Tentative)
ite	07JUL10		GCL / P / J3416 /SUMCP01 (rev 2)
Date	31DEC14		Early Bar Date Revision Checked
ate	07JUL10		29EEB12 Progress markup as of 29Eeb12
	0705011 00.41		
9	07SEP11 09:41		CONSERVATION AND REVITALIZATION (MANAGEMENT CONTRACT) CONSTRUCTION PROGRAMME

Start Date Finish Date Data Date Run Date	07JUL10 31DEC14 07JUL10 07SEP11 09:41	Progress Bar	TP30 CENTRAL POLICE STATION CONSERVATION AND REVITALIZATION (MANAGEMENT CONTRACT) CONSTRUCTION PROGRAMME	Ga	m
	?Primavera Svstems, Inc.				

Annex J

Tree Inspection Reports



Yan Wing (Hong Kong) Environment Management Limited

¢Arie

香港 新界 元朗 新田 米埔村 青山道 14A 號 DD 105

No. 14A, DD105, Castle Peak Road, Mai Po Tsuen, San Tin, Yuen Long, N.T., Hong Kong

通信地址 (Mail Address): 上水郵局信箱 八八九 號 (Sheung Shui Post Office Box 889) Tel: 9776 1987 / 2486 2317 Fax: 2482 4667 E-mail: yanwinghk@hotmail.com

30th March 2012 Our Ref. : YW/TP/GAMMON/2012/3/1

Gammon Construction Limited 28/F Devon House TaiKoo Place 979 King's Road Hong Kong Attn : Mr. Cliff C.H. LEUNG Tel. 2516 8823 Fax.2516 6260

Dear Sir,

Summary of Monthly Inspection Report for the Six Existing Trees at Central Police Station Compound for March. 2012 (Contract Ref. : J3416/400.4/D00025)

Tree	Botanical	Date of Overall Health Condition		
No.	Name	Inspection	Good/Fair/Poor	Remarks
Tree-5	Mangifera indica	19 th Mar. 2012	Good	1. Remove seedlings of "龍眼
	芒果			樹苗" from the planter.
Tree-6	Aleurites moluccana	19 th Mar. 2012	Fair	N.F.A.
	石栗			К
Tree-7	Aleurites moluccana	19 th Mar. 2012	Fair	N.F.A.
	石栗			
Tree-8	Plumeria rubra	19 th Mar. 2012	Fair	1. Remove all barded wires
	紅雞蛋花			away from the trunk.
Tree-9	Araucaria cunninghamia	19 th Mar. 2012	Fair	1. Remove all barded wires
	花旗杉			away from the trunk.
Tree-11	Dracaena marginata	19 th Mar. 2012	Fair	N.F.A.
	馬尾鐵			





Yan Wing (Hong Kong) Environment Management Limited

香港 新界 元朗 新田 米埔村 青山道 14A 號 DD 105 No. 14A, DD105, Castle Peak Road, Mai Po Tsuen, San Tin, Yuen Long, N.T., Hong Kong

通信地址 (Mail Address): 上水郵局信箱 八八九 號 (Sheung Shui Post Office Box 889) Tel: 9776 1987 / 2486 2317 Fax: 2482 4667 E-mail: yanwinghk@hotmail.com

Tree Inspection Reports and Tree Group Inspection Form (Form 1) are attached for your reference and record, please.

I should be much grateful if you could endorse the attached Invoice (No.1017) and fax it to my Office at 2482 4667. Thank you.

Yours faithfully

For and on behalf of Yan Wing (HK) Environment Management Ltd.



(WONG Pak Hay) Horticulture Manager

FORM 1: TREE GROUP INSPECTION FORM 表格 1: 樹群檢査表格

General Information 差	本資料									
	the second s	nstruction Ltd Name of Tree Inspection officer 巡査人員				LAU Man Chung				
File Ref. 檔案編號: YW/TP/GAMMON/2012/3/2 Name of Endorsement Officer 覆核人員姓名: WONG Pak Hay Date of Inspection 巡查日期: March 19, 2012						WONG Pak Hay				
Project/Contract No.合約/			16/400.4/D00025	5					and the second	
Location Information f	Contraction of the second s				an a				an a	
phone and a second or the phone and if all the other shared being the second second second second second second		ation Compo	und	T	Nearby Utility Po	et No	部诉公田	設施編號:		
Location Types 地點類別:			and a state of the second second		Nearby Othinty 10	St NO				
Address :		哈方 nace 空地			L	The second second second second second	anter 路旁花圃	second statements and statements and statements		
(multiple answers allowed)			n Centre 展覽中心			Г	The second secon	pavilion 避雨亭		
可選多於一項)			nt 觀景台				Sitting out area		- / 181-3-	
		_	Walking / nature trail 行山徑 / 自然徑 Others (please specify)其他 (請說明):							
L			lease specify) 共他((副司記均1	0:				///	
General Tree Informati		- House and the second	p				1	and the second se	情把不合適的刪除 	
Main tree species in the group		t. number			Overall health	10000000	erall		ks (Any special tree	
or minority tree species of significant size	of trees	t species or	height (m) 該樹種高度範圍				ctural dition		condition, e.g. dying/dead, pest/disease problem and structural	
在群組內的主要樹種或樹幹			1次(国作里)可)文甲巴国	圍 登暄健康八亿 (good, fair,		1.1.1.1.1.1.1.1	豐結構狀況		soil condition	
胸徑或高度或樹冠範圍較大					poor		od, fair,	其他評語		
的樹種		在群組內		好,良,差)		1 1 T L	r好,良,	(樹木狀况例如:凋謝/枯樹/病蟲害		
(Note 2)	的百份	比/數目*				差)		或結構問題	99; 及泥土狀况)	
Mangifera indica 芒果	17%,	1 No.	16M		GOOD	GO	OD			
Aleurites moluccana 石栗	32%	2 Nos.	10-13M		FAIR	FAI	R			
Plumeria rubra	17%	1 No.	7M	-	FAIR	FA	R			
<u>紅雞蛋花</u> Araucaria	170/	1 No.	13M		FAIR	FA				
cunninghamia 花旗杉 Dracaena									······	
marginata 馬尾鐵	17%	1 No.	8M		FAIR	FAI	R			
Target 目標										
TARGET (people or proper	tv potential	lv affected by	tree/branch failur	me) 目	標(因樹木倒場)	建枝 机	案斷裂而受影	響的人或財產	5	
Does target exist? 目標是得	AND DESCRIPTION OF THE OWNER	x Yes 是	□ No 否						*	
Can target be moved?能否	total and the second se		Parameter and a second	5						
Can the use of site be restr	the state of the second se	the second se			No 否				W-11	
Frequency of use of location	and the second se		And and a state of the state of	63 Æ						
☐ Occasional use 偶爾使				Frea	uent use 經常使	田	Constan	t use 恆常使	田	
Identification of Trees for	Language of the second se					a felal to read				
				IICC I	MI3N / A55C351110	CHIL				
識別下述樹木,以便採取風險 Trees falling under the fo		the second s	到个風險計位		and the second		Number of trees	Damadial as	tion as datailed toos side assumed.	
樹木屬於以下任何一項或多	-		eria		樹木數量		tion or detailed tree risk assessment			
個小圖於以下任何一項或多	小、 "县戎贝力	ŋ						相处词或自力担当	式進行詳細樹木風險評估	
 Trees on com 投訴個案中, 	a solution of the second second second		ral or health pro	oblems	S		NII			
			with brittle wo	and st	ructure and hav	ing	NII			
unsatisfactory	health or	structural c	onditions with fa	failure	potential	mg	1144			
			場風險的樹木 (2							
(3) Tree with maj 有明顯缺陷或	or defects	or health p	roblems				NII	-		
			conditions with	failur	re potential		NII			
生長於非常擠	壓環境而有			i iunui						
Attached Information 附夾資	future									
Site plan 場地平面圖	X	Photo reco	rd 相片紀錄	<u> </u>	Others 其他 (pl	ease :	specify 請說明	(): Month	ly Inspection Reports	
Signature of Tree Inspection Officer :										
Signature of Endorsement Officer:			(一) (成果)(查测)))							
Name of Contractor Yan Wing (HK) Environment Management Ltd.				環境官等						
Date:	30-3-2	30-3-2012								

Note 1: If remedial action (such as pruning) undertaken cannot mitigate the potential risk of tree or branch failure, detailed tree risk assessment (using Form 2) should be carried out.

備註 1: 若風險緩減措施(如枝幹修剪)仍未能解決倒塌或枝條斷裂的潛在風險,應爲該樹進行詳細的樹木風險評估(表格 2)。

Note 2: Please read in conjunction with TMO's Guidelines on Tree Risk Assessment and Management Arrangement (Para. 4.3. refers.)

備註 2: 請參閱樹木管理辦事處的樹木風險評估安排及管理指引(第43節)

Inspection Report for the 6 Existing Trees <u>at Central Police Station Compound</u> (Contract Ref. : J3416/400.4/D00025)

I. TREE NUMBER: Tree-5 Mangifera indica 芒果

II. BASIC INFORMATION :

Height (m)	16m	Crown spread (m)	18m
DBH (mm)	1000mm	Overall Health Condition	Good
		Good/Fair/Poor	
Date of Inspection	19 th March 2012	Last Inspection Date	24 th February 2012

III. COMMENTS :

- 1. Overall health condition of the tree is good.
- 2. Some seedlings of Dimocarpus longan (龍眼樹苗) remained at the planter.
- 3. Two pipes lead water upwards to the tree top for irrigating.
- 4. Cordon zone appears clean and tidy.
- 5. The tree is well-maintained at the time of inspection.


IV. RECOMMENDATIONS :

1. Remove the above-mentioned seedlings (龍眼樹苗) away from the planter.

V. PHOTO RECORD :

Fig 1. Tree	number
	Tree - 5
The second	HILL I'VE
	Mangifera indica 芒果
	the second se
	Maintained by :
	欣榮(香港)環境管理有限公司
	Tel. 9776 1987
	19.03.2012














Signature of Inspection Officer : (Mr. LAU Man-chung, ISA CA–HK0050A)

Signature of Endorsement Officer : (Mr. WONG Pak-hay, Contract Manager)

Name of Contractor :

Dated this :

Yan Wing (HK) Environment Management Ltd.



Inspection Report for the 6 Existing Trees <u>at Central Police Station Compound</u> (Contract Ref. : J3416/400.4/D00025)

I. TREEE NUMBER: Tree-6 Aleurites moluccana 石栗

II. BASIC INFORMATION :

Height (m)	10m	Crown spread (m)	10m
DBH (mm)	510mm	Overall Health Condition Good/Fair/Poor	Fair
Date of Inspection	19 th March 2012	Last Inspection Date	24 th February 2012

III. COMMENTS :

- 1. Overall health condition of the tree is fair.
- 2. The planter is clean and tidy.
- 3. Canvas set up on fencing area to protect trees inside the cordon zone.
- 4. The cordon zone appears clean and tidy.
- 5. The tree is well-maintained at the time of inspection.


IV. RECOMMENDATIONS :

1. No further action is required.

V. PHOTO RECORD :











Signature of Inspection Officer : (Mr. LAU Man-chung, ISA CA-HK0050A)

Signature of Endorsement Officer : (Mr. WONG Pak-hay, Contract Manager)

Name of Contractor :

Dated this :

Yan Wing (HK) Environment Management Ltd.



Inspection Report for the 6 Existing Trees <u>at Central Police Station Compound</u> (Contract Ref. : J3416/400.4/D00025)

I. TREEE NUMBER: Tree-7 Aleurites moluccana 石栗

II. BASIC INFORMATION :

Height (m)	13m	Crown spread (m)	12m
DBH (mm)	650mm	Overall Health Condition	Fair
		Good/Fair/Poor	
Date of Inspection	19 th March 2012	Last Inspection Date	24 th February 2012

III. COMMENTS :

- 1. Overall health condition of the tree is fair.
- 2. Planter is clean and tidy.
- 3. Demolition works took place outside the cordon zone.
- 4. The cordon zone keeps clean and tidy.
- 5. The tree is well maintained at the time of inspection.

IV. RECOMMENDATIONS :

1. No further action is required.

V. PHOTO RECORD :












Fig. 5 Demolition works in progress outside the cordon zone.







Signature of Inspection Officer : (Mr. LAU Man-chung, ISA CA-HK0050A)

Signature of Endorsement Officer : (Mr. WONG Pak-hay, Contract Manager)

Name of Contractor :

Dated this :

Yan Wing (HK) Environment Management Ltd.



Appendix 4

Inspection Report for the 6 Existing Trees <u>at Central Police Station Compound</u> (Contract Ref. : J3416/400.4/D00025)

I. TREEE NUMBER: Tree-8 Plumeria rubra 紅雞蛋花

II. BASIC INFORMATION :

Height (m)	7m	Crown spread (m)	9m
DBH (mm)	430mm	Overall Health Condition	Fair
		Good/Fair/Poor	
Date of Inspection	19 th March 2012	Last Inspection Date	24 th February 2012

III. COMMENTS :

- 1. Overall health condition of the tree is fair.
- 2. The planter is clean and tidy.
- 3. The cordon zone appears clean and tidy.
- 4. Some barded wires remained on the upper trunk.


IV. RECOMMENDATIONS :

1. Remove the barded wires away from the mid trunk.


V. PHOTO RECORD :











Signature of Inspection Officer : (Mr. LAU Man-chung, ISA CA-HK0050A)

Signature of Endorsement Officer : (Mr. WONG Pak-hay, Contract Manager)

Name of Contractor :

Dated this :

Yan Wing (HK) Environment Management Ltd.



Inspection Report for the 6 Existing Trees <u>at Central Police Station Compound</u> (Contract Ref. : J3416/400.4/D00025)

I. TREEE NUMBER: Tree - 9 Araucaria cunninghamia 花旗杉

II. BASIC INFORMATION :

Height (m)	eight (m) 13m Crown spread (m)		5m	
DBH (mm)	230mm	Overall Health Condition	Fair	
		Good/Fair/Poor		
Date of Inspection	19 th March 2012	Last Inspection Date	24 th February 2012	

III. COMMENTS :

- 1. Overall health condition of the tree is fair.
- 2. The planter is clean and tidy.
- 3. The cordon appears clean and tidy.
- 4. Lots of barded wire remained on the upper trunk of Tree-9.
- 5. Demolition works took place outside the cordon zone.


IV. RECOMMENDATIONS :

1. Remove the barded wires away from Tree-9.


V. PHOTO RECORD :











Signature of Inspection Officer : (Mr. LAU Man-chung, ISA CA-HK0050A)

Signature of Endorsement Officer : (Mr. WONG Pak-hay, Contract Manager)

Name of Contractor :

Dated this :

Yan Wing (HK) Environment Management Ltd.



Inspection Report for the 6 Existing Trees <u>at Central Police Station Compound</u> (Contract Ref. : J3416/400.4/D00025)

I. TREEE NUMBER: Tree -11 Dracaena marginata 馬尾鐵

II. BASIC INFORMATION :

Height (m)	8m	Crown spread (m)	2m
DBH (mm)	170mm	Overall Health Condition	Fair
		Good/Fair/Poor	
Date of Inspection	19 th March 2012	Last Inspection Date	24 th February 2012

III. COMMENTS :

- 1. Overall health condition of the tree is fair.
- 2. The planter appears clean and tidy.
- 3. Two doors are properly locked and restrict admittance to the cordon zone.
- 4. The tree is well-maintained at the time of inspection.


IV. RECOMMENDATIONS :

1. No further action is required.

V. PHOTO RECORD :














Name of Contractor :

Dated this :

Yan Wing (HK) Environment Management Ltd.



Annex K

Environmental Complaint, Environmental Summon and Prosecution Log

Reporting Month	Number of Complaints in Reporting Month	Number of Summons/Prosecutions in Reporting Month
November 2011	0	0
December 2011	0	0
January 2012	0	0
February 2012	0	0
March 2012	4	0
Overall Total	4	0


Annex K Cumulative Complaint and Summons/Prosecutions Log





賽馬會文物保育有限公司 The Jockey Club CPS Limited

Central Police Station Conservation and Revitalisation Project



COMPLAINT INVESTIGATION FORM

Basic Information of Complaint

Log Number:	2012/03/001
Date of Complaint Received	2 March 2012
Location of Complaint	Project Site
Nature of Complaint	Noise and Light nuisance
Complaint Received by	GCL
Complainant	An adjacent resident (Mr. Kwong)

Details of Complaint

On 2 March, GCL received a complaint on the following aspects:

- 1. Noise generated from people speaking loudly and noisy construction work during day time. The complainant did not specify the exact date, time and type of noise.
- 2. Noise nuisance was noted from people and vehicle delivery nearby the project site at night time. No specific date, time and exact location were given.
- 3. Light nuisance caused by spot light along Old Bailey Street was noted during the night time. The complainant did not specify the date, time and exact location of the light.

Investigation Report

- 1. According to the works summary provided by the Contractor, construction work conducted included demolition works between Block 3 and Block 8, and Block 9, modification works of the site gantry nearby Block 8, minor sundry enabling/opening up works. No night-time works were conducted.
- 2. Weekly daytime noise measurement were conducted at NM2 (Ho Fook Building) along Old Bailey Street and the recorded noise levels are in a range of 64.9 and 66.6 dB(A) measured on 15 Feb, 21 Feb and 27 Feb 2012. The measured noise levels complied with the noise criterion and no exceedance were recorded.
- 3. Regarding the noise from the people during daytime, workers within the worksites, pedestrians or adjacent users along Bailey Street may be the sources of the noise from the people as no sufficient information was provided by the complainant.
- 4. Regarding the noise from the noisy construction works, the measured noise levels showed that no exceedance of the noise criteria.
- 5. Regarding the noise generated from people and vehicle delivery at night-time, since no night-time construction works were conducted, the noise generated from people and vehicle delivery at night-time should not be related to the Project.
- 6. Regarding the light nuisance, the possible source of glare would be the two spotlights installed near the entrance of the gate at Old Bailey Street.

Mitigation Measures and Follow-Up Actions Recommended to Contractor

Based on the above investigation, although some issues are not related to Projects, the following mitigation measures are proposed to Contractor to further minimize the nuisance to the adjacent users:

- Remind the workers to lower down the voice especially outside the site area during day time and night time if night-time work is conducted;
- Provide acoustic curtain to further reduce the noise generated from the demolition work;
- Switch off the spot light automatically near the entrance of gate at Old Bailey Street after 8:00pm. All lights should be directed towards the project site.

The Contractor are also reminded to implement all relevant noise and landscape and visual mitigation measures pecified in the EIA, EM&A Manual, EMP, Method Statements, General and Particular Specifications of this Project to avoid causing noise and light nuisance.

The Contractor has implemented the above mitigation measures/recommendations on 3 March 2012.

Date of File Closed : 6 March 2012

Approved and Filed by:


(Winnie Ko, ET Leader) Date: 7 March 2012





賽馬會文物保育有限公司 The Jockey Club CPS Limited

Central Police Station Conservation and Revitalisation Project



COMPLAINT INVESTIGATION FORM

Basic Information of Complaint

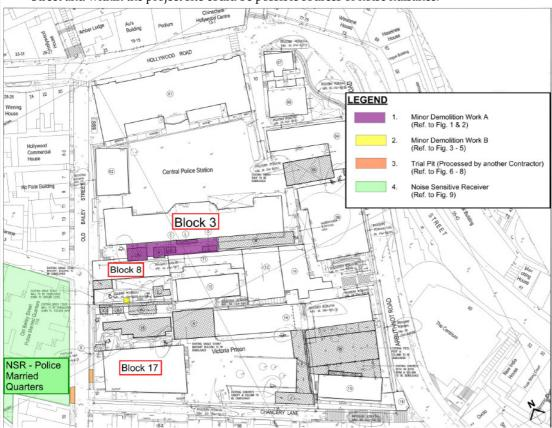
Log Number:	2012/03/002
Date of Complaint Received	7 March 2012
Location of Complaint	Project Site and Old Bailey Street
Nature of Complaint	Noise nuisance
Complaint Received by	GCL
Complainant	A resident of the Police Married Quarters adjacent to Old Bailey Street

Details of Complaint

On 7 March, GCL received a complaint from a resident of the Police Married Quarter adjacent to Old Bailey Street on the noise nuisance from construction work since the morning time. The complainant requested for the completion date of the noisy construction work.

Investigation Report

- 1. According to the works summary provided by the Contractor, construction work conducted included demolition works between Block 3 and Block 8, and nearby Block 8 and gantry entrance; and asbestos abatement work at Block 16. It was also noted that trial pit work for WSD's project was conducted by another contractor at Old Bailey Street.
- 2. It was noted that the location of the trial pit work is nearer to the residence of the complainant compared to the construction works of the project (see the figure below). Both the construction works by another contractor at Old Bailey Street and within the project site could be possible sources of noise nuisance.



Mitigation Measures and Follow-Up Actions Recommended to Contractor

Based on the above investigation, the following mitigation measures are proposed to the Contractor to further minimize the nuisance to the adjacent users:

- Provide acoustic curtain to reduce the noise generated from the demolition work; and
- Install a silencer to the breaker used.

The Contractor has replied to the complainant on 7 March 2012 that the construction work at Old Bailey Street would be completed within two days 9 (as indicated verbally by WSD's contractor) and the demolition work within the project site would be completed by end of Mar 2012 and the above mitigation measures will be implemented.

The Contractor are also reminded to implement all relevant noise and landscape and visual mitigation measures specified in the EIA, EM&A Manual, EMP, Method Statements, General and Particular Specifications of this Project to avoid causing noise and light nuisance.

The Contractor has implemented the above mitigation measures/recommendations on 8 March 2012.

Date of File Closed : 9 March 2012

Approved and Filed by:


(Winnie Ko, ET Leader) Date: 9 March 2012





賽馬會文物保育有限公司 The Jockey Club CPS Limited

Central Police Station Conservation and Revitalisation Project



COMPLAINT INVESTIGATION FORM

Basic Information of Complaint

Log Number:	2012/03/003
Date of Complaint Received	22 March 2012
Location of Complaint	Project Site
Nature of Complaint	Noise nuisance
Complaint Received by	Hong Kong Jockey Club (HKJC)
Complainant	Savills Residence Limited (Property management of the Mood@Soho)

Details of Complaint

On 22 March, HKJC received a complaint on the following aspects:

- 1. The construction work has commenced too early in the morning (at around 8am) and caused noise nuisance to the tenants.
- 2. Heavy / noisy machinery was used early in the morning and the complainant has suggested to arrange heavy construction works 30 mins to an hour later.
- 3. The complainant has suggested to install sound barriers to reduce the noise level.

Investigation Report

- According to the works summary provided by the Contractor, construction work conducted included demolition works between Block 3 and Block 8, and Block 16; minor works to set up the crawler crane and piling machine around Block 18.
- 2. Weekly daytime noise measurement were conducted at NM1 (Chancery Mansion) along Chancery Lane and the recorded noise level is 67.7 dB(A) measured on 21March 2012 (a day before the date of complaint received). The measured noise level is below the noise criterion.
- 3. Regarding the noise generated from the construction works, the measured noise levels showed that no exceedance of the noise criteria.

Mitigation Measures and Follow-Up Actions Recommended to Contractor

Based on the above investigation, the following mitigation measures are proposed to minimize the noise nuisance to the adjacent users:

- Provide acoustic curtain and silencer to the handheld mechanical equipment, and adopt a quieter demolition method (e.g. the use of crusher) to further reduce the noise generated from the demolition work;
- Provide enclosure to the coming piling works to reduce the noise generated during piling; and
- Arrange heavy/noisy construction works to be conducted after 8:30am to avoid noise nuisance to the adjacent residents.

The Contractor are also reminded to implement all relevant noise mitigation measures specified in the EIA, EM&A Manual, EMP, Method Statements, General and Particular Specifications of this Project to avoid causing noise nuisance.

Date of File Closed : 3 April 2012

Approved and Filed by:


(Winnie Ko, ET Leader) Date: 3 April 2012





賽馬會文物保育有限公司 The Jockey Club CPS Limited

Central Police Station Conservation and Revitalisation Project



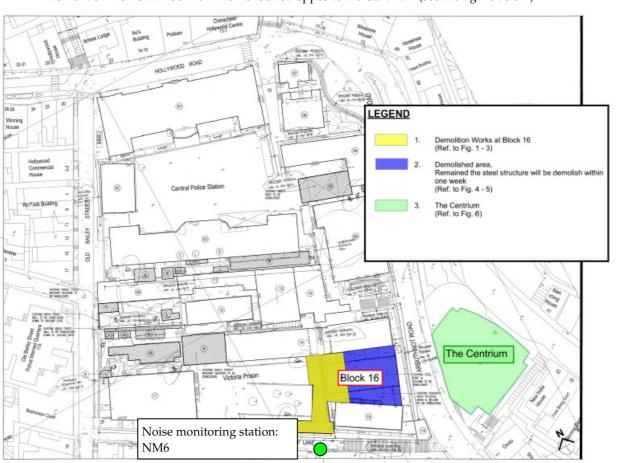
COMPLAINT INVESTIGATION FORM

Basic Information of Complaint

Log Number:	2012/03/004
Date of Complaint Received	28 March 2012
Location of Complaint	Project Site
Nature of Complaint	Noise nuisance
Complaint Received by	Gammon Construction Limited (GCL)
Complainant	Mr Cheng (Property management of the Centrium)

Details of Complaint

On 28 March, GCL received a complaint from the property management of the Centrium on the noise nuisance from demolition works within the project site opposite the Centrium during the week.



1. According to the works summary provided by the Contractor, construction work conducted during the week included demolition works at Block 16 which is located opposite the Centrium (see the figure below).

- 2. It was noted that the location of the demolition works at Building 16 is the nearest to the complainant. The construction noise from the demolition works at Building 16 could be possible sources of noise nuisance noted by the complainant.
- 3. Weekly daytime noise measurement was conducted at NM6 (Chancery Mansion) along Chancery Lane from 11:24am to 11:54am on 27 March 2012 (a day before the date of complaint received) (see above figure) and the recorded noise level is 74.9 dB(A). During the measurement, demolition works between Blocks 3 and 8 and at Block 16 were being carried out. The measured noise level is below the noise criterion.
- 4. The construction works carried out during the noise measurement is similar to that carried out during the period mentioned by the complainant and the measured noise levels showed that no exceedance of the noise criterion.
- 5. Although no exceedance of noise criterion is found, mitigation measures during demolition works should be recommended to further reduce the noise generated from the construction works.

Mitigation Measures and Follow-Up Actions Recommended to Contractor

Based on the above investigation, although no exceedance of noise criteria, the noise level measured on a day before the complaint received is close to the noise criterion. Apart from implementing all relevant noise mitigation measures specified in EIA, EM&A Manual, EMP, Method Statements, General and Particular Specifications of this Project, the following mitigation measures are proposed to further minimize the noise nuisance to the adjacent users:

• Provide acoustic curtain and silencer to the handheld mechanical equipment to further reduce the noise generated from the demolition work

Date of File Closed :

3 April 2012

Approved and Filed by:

(Winnie Ko, ET Leader) Date: 3 April 2012

Annex L

Records of Vibration Monitoring



Demolition Works Central Police Station Compound at No. 10, Hollywood Road Record of Vibration Monitoring

Record of

Vibration Monitoring for

Demolition Works at

Central Police Station Compound at

No. 10, Hollywood Road

Report No. 4

(20 February 2012 ~ 3 March 2012)





Demolition Works Central Police Station Compound at No. 10, Hollywood Road Record of Vibration Monitoring

Stage: Initial Stage (Baseline) for stage 1

Date	Time	Location of Check Points	Result (Max. Point) (mm/s)	Monitoring Duration (Mins)	Location of Demolition Work
23 Dec 2011	11:05	VM1	0.51	5	
23 Dec 2011	14:18	VM4	0.25	5	
23 Dec 2011	14:27	VM5	0.63	5	
23 Dec 2011	13:30	VM6	0.13	5	No demolition
23 Dec 2011	14:40	VM7	0.13	5	activity
23 Dec 2011	14:06	VM8	0.13	5	
23 Dec 2011	13:21	VM9	0.13	5	
23 Dec 2011	13:41	VM10	0.13	5	

Stage: Initial Stage (Baseline) for stage 2

Date	Time	Location of Check Points	Result (Max. Point) (mm/s)	Monitoring Duration (Mins)	Location of Demolition Work
24 February 2012	17:41	VM1	0.25	5	
24 February 2012	17:17	VM3	0.25	5	
24 February 2012	17:50	VM5	0.25	5	
24 February 2012	17:53	VM6	0.32	5	
24 February 2012	17:57	VM8	0.35	5	
24 February 2012	18:02	VM9	0.35	5	
24 February 2012	15:01	VM11	0.13	5	No demolition
24 February 2012	15:57	VM12	0.13	5	activitiy
24 February 2012	15:37	VM13	1.14	5	
24 February 2012	15:20	VM14	0.13	5	
24 February 2012	15:48	VM15	0.13	5	
24 February 2012	16:18	VM16	0.89	5	
24 February 2012	16:02	VM17	0.13	5	
24 February 2012	16:51	VM18	0.13	5	
24 February 2012	16:39	VM19	0.13	5	





Demolition Works Central Police Station Compound at No. 10, Hollywood Road Record of Vibration Monitoring

Stage: Stage 1

Date	Time	Location of Check Points	Result (Max. Point) (mm/s)	Monitoring Duration (Mins)	Location of Demolition Work	
20 Feb 2012		VM1				
20 Feb 2012		VM4				
20 Feb 2012		VM5				
20 Feb 2012	No Demolition	VM6				
20 Feb 2012	Works	VM7	1	No Demolition	Works	
20 Feb 2012		VM8				
20 Feb 2012		VM9				
20 Feb 2012		VM10				

Date	Time	Location of Check Points	Result (Max. Point) (mm/s)	Monitoring Duration (Mins)	Location of Demolition Work	
21 Feb 2012		VM1				
21 Feb 2012		VM4				
21 Feb 2012		VM5				
21 Feb 2012	No	VM6				
21 Feb 2012	Demolition	VM7	1	No Demolition	Works	
21 Feb 2012	Works	VM8				
21 Feb 2012]	VM9				
21 Feb 2012		VM10	_			

Date	Time	Location of Check Points	Result (Max. Point) (mm/s)	Monitoring Duration (Mins)	Location of Demolition Work	
22 Feb 2012		VM1				
22 Feb 2012		VM4				
22 Feb 2012		VM5				
22 Feb 2012	No	VM6				
22 Feb 2012	Demolition	VM7	1	No Demolition	Works	
22 Feb 2012	Works	VM8				
22 Feb 2012		VM9				
22 Feb 2012		VM10				





Demolition Works Central Police Station Compound at No. 10, Hollywood Road Record of Vibration Monitoring

Date	Time	Location of Check Points	Result (Max. Point) (mm/s)	Monitoring Duration (Mins)	Location of Demolition Work	
23 Feb 2012		VM1				
23 Feb 2012		VM4				
23 Feb 2012		VM5				
23 Feb 2012	No	VM6				
23 Feb 2012	Demolition	VM7	1	No Demolition	Works	
23 Feb 2012	Works	VM8				
23 Feb 2012		VM9				
23 Feb 2012		VM10				

Date	Time	Location of Check Points	Result (Max. Point) (mm/s)	Monitoring Duration (Mins)	Location of Demolition Work	
24 Feb 2012		VM1				
24 Feb 2012		VM4				
24 Feb 2012		VM5				
24 Feb 2012	No	VM6				
24 Feb 2012	Demolition	VM7	1	No Demolition	Works	
24 Feb 2012	Works	VM8				
24 Feb 2012		VM9				
24 Feb 2012		VM10				

Date	Time	Location of Check Points	Result (Max. Point) (mm/s)	Monitoring Duration (Mins)	Location of Demolition Work	
25 Feb 2012		VM1				
25 Feb 2012		VM4				
25 Feb 2012		VM5				
25 Feb 2012	No	VM6				
25 Feb 2012	Demolition	VM7	l	No Demolition	Works	
25 Feb 2012	Works	VM8				
25 Feb 2012		VM9				
25 Feb 2012		VM10				





Demolition Works Central Police Station Compound at No. 10, Hollywood Road Record of Vibration Monitoring

Date	Time	Location of Check Points	Result (Max. Point) (mm/s)	Monitoring Duration (Mins)	Location of Demolition Work	
27 Feb 2012		VM1				
27 Feb 2012		VM4				
27 Feb 2012		VM5				
27 Feb 2012	No	VM6				
27 Feb 2012	Demolition	VM7	1	No Demolition	Works	
27 Feb 2012	Works	VM8				
27 Feb 2012		VM9				
27 Feb 2012		VM10				

Date	Time	Location of Check Points	Result (Max. Point) (mm/s)	Monitoring Duration (Mins)	Location of Demolition Work	
28 Feb 2012		VM1				
28 Feb 2012		VM4				
28 Feb 2012		VM5				
28 Feb 2012	No	VM6				
28 Feb 2012	Demolition	VM7	1	No Demolition	Works	
28 Feb 2012	Works	VM8				
28 Feb 2012		VM9				
28 Feb 2012		VM10	_			

Date	Time	Location of Check Points	Result (Max. Point) (mm/s)	Monitoring Duration (Mins)	Location of Demolition Work	
29 Feb 2012		VM1				
29 Feb 2012		VM4				
29 Feb 2012		VM5				
29 Feb 2012	No	VM6				
29 Feb 2012	Demolition	VM7	1	No Demolition	Works	
29 Feb 2012	Works	VM8				
29 Feb 2012		VM9				
29 Feb 2012		VM10				





Demolition Works Central Police Station Compound at No. 10, Hollywood Road Record of Vibration Monitoring

Date	Time	Location of Check Points	Result (Max. Point) (mm/s)	Monitoring Duration (Mins)	Location of Demolition Work	
1 Mar 2012		VM1				
1 Mar 2012		VM4				
1 Mar 2012		VM5	No Demolition Works			
1 Mar 2012	No	VM6				
1 Mar 2012	Demolition	VM7				
1 Mar 2012	Works	VM8				
1 Mar 2012]	VM9				
1 Mar 2012		VM10	1			

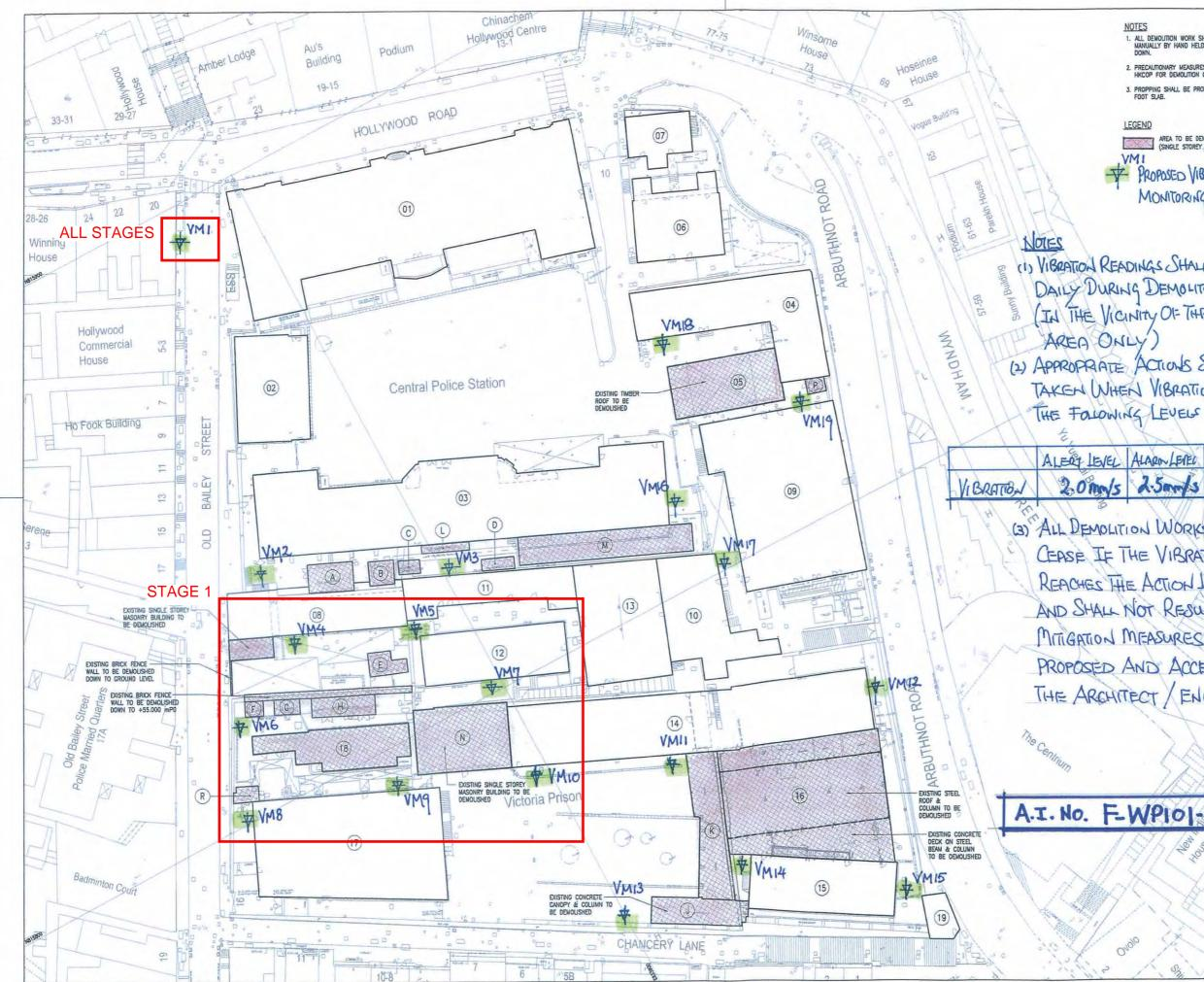
Date	Time	Location of Check Points	Result (Max. Point) (mm/s)	Monitoring Duration (Mins)	Location of Demolition Work		
2 Mar 2012		VM1					
2 Mar 2012		VM4					
2 Mar 2012		VM5					
2 Mar 2012	No	VM6					
2 Mar 2012	Demolition	VM7	1	No Demolition	Works		
2 Mar 2012	Works	VM8					
2 Mar 2012		VM9					
2 Mar 2012		VM10					

Stage: stage 2

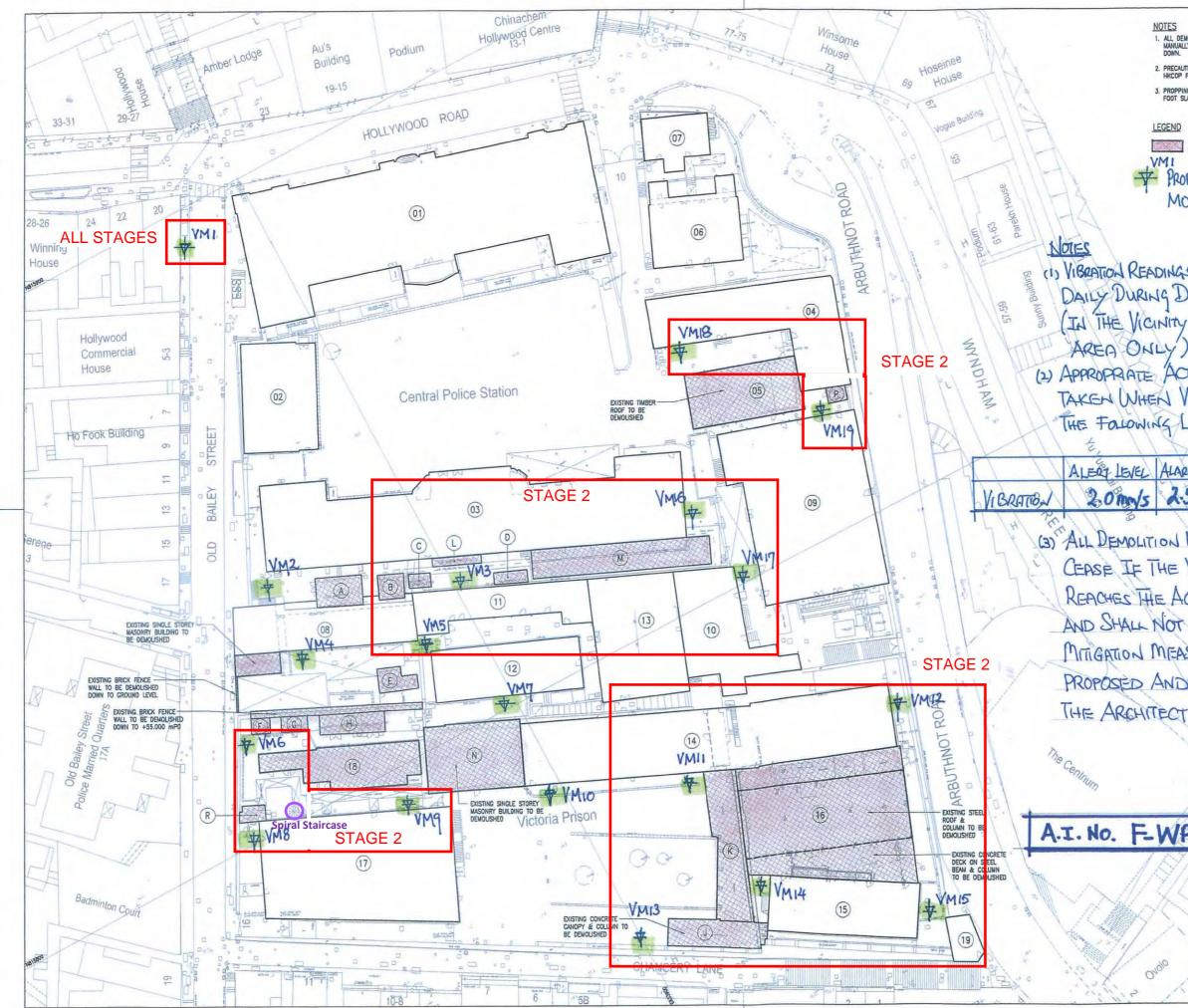
Date	Time	Location of Check Points	Result (Max. Point) (mm/s)	Monitoring Duration (Mins)	Location of Demolition Work
3 Mar 2012	11:48	VM1	0.52	5	
3 Mar 2012	11:35	VM3	0.25	5	
3 Mar 2012	11:23	VM5	0.25	5	
3 Mar 2012	9:54	VM6	0.51	5	
3 Mar 2012	9:47	VM8	0.53	5	
3 Mar 2012	9:58	VM9	0.51	5	
3 Mar 2012	10:02	VM11	0.32	5	Demolition of
3 Mar 2012	10:38	VM12	0.27	5	Spiral
3 Mar 2012	10:10	VM13	0.48	5	Staircase
3 Mar 2012	10:18	VM14	0.25	5	
3 Mar 2012	10:30	VM15	0.28	5	
3 Mar 2012	10:57	VM16	0.78	5	
3 Mar 2012	10:50	VM17	0.62	5	
3 Mar 2012	11:07	VM18	0.27	5	
3 Mar 2012	11:15	VM19	0.25	5	







.D. Rof. No. 屋亭書檔案编 -1/3055, 10 (HII) F.S.D. Ref. No. 消防虚指案编 1. ALL DEMOLITION WORK SHALL BE CARRIED OUT MANUALLY BY HAND HELD EQUIPMENT FROM TO DOWN PRECAUTIONARY MEASURES SHALL FOLLOW THE HKCOP FOR DEMOLITION OF BUILDINGS 2004. PROPPING SHALL BE PROVIDED UNDERNEATH ALL FOOT SLAB. LEGEND AREA TO BE DEMOLISHED (SINGLE STOREY CONCRETE BUILDING U.N.O.) VMI PROPOSED VIBRATION MONITORING STATION (1) VIBRATION READINGS SHALL BE TAKEN DAILY DURING DEMOLITION WORKS (IN THE VICINITY OF THE WORKS Key Plan 索引圖 (2) APPROPRIATE ACTIONS SITAL BE TAKEN WHEN VIBRATION REACHES ALERT LEVEL ALARM LEVEL ACTION LEVEL BD SUBMISSION 20mm/s 2.5mm/s 3.0mm/s wing Status 製圖狀況 of relevant consultants。 本匯結及其內容的版權是有關關問公司所有 - No part of the drawing not 範疇同公司所有. - No part of the drawing and the dealign contained here may be represented without the prior written consert (relevant consultants, 未述有種類的公司書面向主,不得接到走面於內任的 内容成設計。 (3) ALL DEMOLITION WORKS SHALL CEASE IF THE VIBRATION Do not take measurements o 切向直接從靈紙上豐厚尺寸 Check and varity all cimensions on site 所有尺寸必须在工地現場後受及審核 Read this drawing in conjunction with the specification and all other related drawings. 注意起应该保凭信息的复数其它有酬面低一切問題。 REACHES THE ACTION LEVEL, Notly the relevant consusants in reducing in any discrepancy found herein, 加發現內容有任何謬認之道, 應立刻通知有關觀 AND SHALL NOT RESUME UNTIL Client 12 ± MITIGATION MEASURES ARE Desion Consulta PROPOSED AND ACCEPTED BY HERZOG & DE MEURON ervation Architec THE ARCHITECT / ENGINEER whited / A ROCCO 计字 Structural Engineer / RSE E & M Engine ARUP Project 제표 CENTRAL POLICE STATION CONSERVATION AND REVITALISATION A.I. No. F-WP101-004 (OVERALL) VIBRATION MONITORING Scale 比원 Drawn NIE 1:300@A1 P.C. Checked 12 \$1 T.H. Drawing No. #52 DE-OAP209674-L-100 02 Ol 11 NOU 2011



.D. Rof. No. 屋亭書檔案编 -1/3055, 10 (HII) FSD Ref No 通防虚控家 1. ALL DEMOLITION WORK SHALL BE CARRIED OUT MANUALLY BY HAND HELD EQUIPMENT FROM TO DOWN PRECAUTIONARY MEASURES SHALL FOLLOW THE HKCOP FOR DEMOLITION OF BUILDINGS 2004. PROPPING SHALL BE PROVIDED UNDERNEATH ALL FOOT SLAB. LEGEND AREA TO BE DEMOLISHED (SINGLE STOREY CONCRETE BUILDING U.N.O.) VMI PROPOSED VIBRATION MONITORING STATION (1) VIBRATION READINGS SHALL BE TAKEN DAILY DURING DEMOLITION WORKS (IN THE VICINITY OF THE WORKS Key Plan 索引圖 (2) APPROPRIATE ACTIONS SITAL BE TAKEN WHEN VIBRATION REACHES THE FOLLOWING LEVELS ALERT LEVEL ALARM LEVEL ACTION LEVEL BD SUBMISSION 20mm/s 2.5mm/s 3.0mm/s wing Status 製圖狀況 of relevant consultants。 本匯結及其內容的版權是有關關問公司所有 No part of the drawing and the design con may be reproduced without the prior write (3) ALL DEMOLITION WORKS SHALL ...ay we reproduced without the prior written consent relevant consultants. 未經有個額同公司實面同言。不得接點此圖終內任 內容成設計 CEASE IF THE VIBRATION Do not take measurements o 切向直接從靈紙上豐厚尺寸 Check and varity all cimensions on site 所有尺寸必须在工地現場後受及審核 Read this drawing in conjunction with the specification and all other related drawings. 注意起应该保凭信息的复数其它有酬面低一切問題。 REACHES THE ACTION LEVEL, Notly the relevant consusants in reducing in any discrepancy found herein, 加發現內容有任何謬認之道, 應立刻通知有關觀 AND SHALL NOT RESUME UNTIL Client 12 ± MITIGATION MEASURES ARE Desion Consulta PROPOSED AND ACCEPTED BY HERZOG & DE MEURON THE ARCHITECT / ENGINEER whited / A ROCCO 计字 Structural Engineer / RSE E & M Engine ARUP Project 제표 CENTRAL POLICE STATION CONSERVATION AND REVITALISATION A.I. No. F-WP101-004 (OVERALL) VIBRATION MONITORING Scale 比원 Drawn NIE 1:300@A1 P.C. Checked 12 11 T.H. Drawing No. #12 DE-OAP209674-L-100 02 Ol 11 NOU 2011



Demolition Works Central Police Station Compound at No. 10, Hollywood Road Record of Vibration Monitoring

Record of

Vibration Monitoring for

Demolition Works at

Central Police Station Compound at

No. 10, Hollywood Road








Demolition Works Central Police Station Compound at No. 10, Hollywood Road Record of Vibration Monitoring

Stage: Initial Stage (Baseline) for stage 2

Date	Time	Location of Check Points	Result (Max. Point) (mm/s)	Monitoring Duration (Mins)	Location of Demolition Work
24 February 2012	17:41	VM1	0.25	5	
24 February 2012	17:17	VM3	0.25	5	
24 February 2012	17:50	VM5	0.25	5	
24 February 2012	17:53	VM6	0.32	5	
24 February 2012	17:57	VM8	0.35	5	
24 February 2012	18:02	VM9	0.35	5	
24 February 2012	15:01	VM11	0.13	5	No demolition
24 February 2012	15:57	VM12	0.13	5	activitiy
24 February 2012	15:37	VM13	1.14	5	
24 February 2012	15:20	VM14	0.13	5	
24 February 2012	15:48	VM15	0.13	5	
24 February 2012	16:18	VM16	0.89	5	
24 February 2012	16:02	VM17	0.13	5	
24 February 2012	16:51	VM18	0.13	5	
24 February 2012	16:39	VM19	0.13	5	







.D. Rof. No. 屋亭書檔案编 -1/3055, 10 (HII) FSD Ref No 通防虚控家 1. ALL DEMOLITION WORK SHALL BE CARRIED OUT MANUALLY BY HAND HELD EQUIPMENT FROM TO DOWN PRECAUTIONARY MEASURES SHALL FOLLOW THE HKCOP FOR DEMOLITION OF BUILDINGS 2004. PROPPING SHALL BE PROVIDED UNDERNEATH ALL FOOT SLAB. LEGEND AREA TO BE DEMOLISHED (SINGLE STOREY CONCRETE BUILDING U.N.O.) VMI PROPOSED VIBRATION MONITORING STATION (1) VIBRATION READINGS SHALL BE TAKEN DAILY DURING DEMOLITION WORKS (IN THE VICINITY OF THE WORKS Key Plan 索引圖 (2) APPROPRIATE ACTIONS SITAL BE TAKEN WHEN VIBRATION REACHES THE FOLLOWING LEVELS ALERT LEVEL ALARM LEVEL ACTION LEVEL BD SUBMISSION 20mm/s 2.5mm/s 3.0mm/s wing Status 製圖狀況 of relevant consultants。 本匯結及其內容的版權是有關關問公司所有 No part of the drawing and the design con may be reproduced without the prior write (3) ALL DEMOLITION WORKS SHALL ...ay we reproduced without the prior written consent relevant consultants. 未經有個額同公司實面同言。不得接點此圖終內任 內容成設計 CEASE IF THE VIBRATION Do not take measurements o 切向直接從靈紙上豐厚尺寸 Check and varity all cimensions on site 所有尺寸必须在工地現場後受及審核 Read this drawing in conjunction with the specification and all other related drawings. 注意起应该保凭信息的复数其它有酬面低一切問題。 REACHES THE ACTION LEVEL, Notly the relevant consusants in reducing in any discrepancy found herein, 加發現內容有任何謬認之道, 應立刻通知有關觀 AND SHALL NOT RESUME UNTIL Client 12 ± MITIGATION MEASURES ARE Desion Consulta PROPOSED AND ACCEPTED BY HERZOG & DE MEURON THE ARCHITECT / ENGINEER whited / A ROCCO 计字 Structural Engineer / RSE E & M Engine ARUP Project 제표 CENTRAL POLICE STATION CONSERVATION AND REVITALISATION A.I. No. F-WP101-004 (OVERALL) VIBRATION MONITORING Scale 比원 Drawn NIE 1:300@A1 P.C. Checked 12 11 T.H. Drawing No. #12 DE-OAP209674-L-100 02 Ol 11 NOU 2011



Demolition Works Central Police Station Compound at No. 10, Hollywood Road Record of Vibration Monitoring

Record of

Vibration Monitoring for

Demolition Works at

Central Police Station Compound at

No. 10, Hollywood Road

Report No. 5

(5 March 2012 ~ 17 March 2012)





Demolition Works Central Police Station Compound at No. 10, Hollywood Road Record of Vibration Monitoring

Stage: Initial Stage (Baseline) for stage 1

Date	Time	Location of Check Points	Result (Max. Point) (mm/s)	Monitoring Duration (Mins)	Location of Demolition Work
23 Dec 2011	11:05	VM1	0.51	5	
23 Dec 2011	14:18	VM4	0.25	5	
23 Dec 2011	14:27	VM5	0.63	5	
23 Dec 2011	13:30	VM6	0.13	5	No demolition
23 Dec 2011	14:40	VM7	0.13	5	activity
23 Dec 2011	14:06	VM8	0.13	5	
23 Dec 2011	13:21	VM9	0.13	5	
23 Dec 2011	13:41	VM10	0.13	5	

Stage: Initial Stage (Baseline) for stage 2

Date	Time	Location of Check Points	Result (Max. Point) (mm/s)	Monitoring Duration (Mins)	Location of Demolition Work
24 February 2012	17:41	VM1	0.25	5	
24 February 2012	17:17	VM3	0.25	5	
24 February 2012	17:50	VM5	0.25	5	
24 February 2012	17:53	VM6	0.32	5	
24 February 2012	17:57	VM8	0.35	5	
24 February 2012	18:02	VM9	0.35	5	
24 February 2012	15:01	VM11	0.13	5	No demolition
24 February 2012	15:57	VM12	0.13	5	activity
24 February 2012	15:37	VM13	1.14	5	
24 February 2012	15:20	VM14	0.13	5	
24 February 2012	15:48	VM15	0.13	5	
24 February 2012	16:18	VM16	0.89	5	
24 February 2012	16:02	VM17	0.13	5	
24 February 2012	16:51	VM18	0.13	5	
24 February 2012	16:39	VM19	0.13	5	





Demolition Works Central Police Station Compound at No. 10, Hollywood Road Record of Vibration Monitoring

Stage: Stage 2 (Notes: No demolition activities for stage 1 during the period on 5 March

2012 to 17 March 2012)

Stage: stage 2

Date	Time	Location of Check Points	Result (Max. Point) (mm/s)	Monitoring Duration (Mins)	Location of Demolition Work	
		VM1		· · · · ·		
		VM3				
		VM5				
		VM6				
		VM8				
5.14 1.0040		VM9		No Demolition Works		
5 March 2012	No Demolition	VM11	ſ			
	Works	VM12				
		VM13				
		VM14				
		VM15				
		VM16				
		VM17				
		VM18				
		VM19				

Date	Time	Location of Check Points	Result (Max. Point) (mm/s)	Monitoring Duration (Mins)	Location of Demolition Work
6 March 2012	No Demolition Works	VM1 VM3 VM5 VM6 VM8 VM9 VM11 VM12 VM12 VM13 VM14 VM15 VM16 VM17 VM18 VM19	٦	No Demolition	Works
		2			





Date	Time	Location of Check Points	Result (Max. Point) (mm/s)	Monitoring Duration (Mins)	Location of Demolition Work	
		VM1				
		VM3 VM5				
		VM6				
		VM8		No Demolition Works		
7 March 2012	No Demolition	VM9	•			
	Works	VM11	I			
	Works	VM12				
		VM13 VM14				
		VM14 VM15				
		VM16				
		VM17				
		VM18				
		VM19				

Date	Time	Location of Check Points	Result (Max. Point) (mm/s)	Monitoring Duration (Mins)	Location of Demolition Work	
		VM1				
		VM3				
		VM5				
		VM6				
		VM8		No Demolition Works		
Q March 2012	No Domolition	VM9				
8 March 2012	No Demolition	VM11	I			
	Works	VM12				
		VM13				
		VM14				
		VM15				
		VM16				
		VM17				
		VM18				
		VM19				





Date	Time	Location of Check Points	Result (Max. Point) (mm/s)	Monitoring Duration (Mins)	Location of Demolition Work
9 March 2012	No Demolition Works	VM1 VM3 VM5 VM6 VM8 VM9 VM11 VM12 VM12 VM13 VM14 VM15 VM16 VM17 VM18 VM19	1	No Demolition	Works

Date	Time	Location of Check Points	Result (Max. Point) (mm/s)	Monitoring Duration (Mins)	Location of Demolition Work
	11:53	VM1	0.76	5	
	11:25	VM3	0.25	5	
	11:34	VM5	0.25	5	
	9:25	VM6	0.25	5	
	9:34	VM8	0.13	5	
	9:42	VM9	0.13	5	
	10:07	VM11	0.76	5	Demolition of
10 Mar 2012	10:31	VM12	0.13	5	Building No. 16
	9:54	VM13	0.13	5	
	10:16	VM14	0.25	5	
	10:23	VM15	0.25	5	
	10:48	VM16	0.13	5	
	10:40	VM17	0.13	5	
	11:12	VM18	0.13	5	
	11:03	VM19	0.13	5	





Date	Time	Location of Check Points	Result (Max. Point) (mm/s)	Monitoring Duration (Mins)	Location of Demolition Work
	14:50	VM1	1.43	5	
	14:53	VM3	1.27	5	
	12:02	VM5	0.87	5	
	13:32	VM6	0.63	5	
	13:23	VM8	0.25	5	
	13:14	VM9	0.13	5	
	13:46	VM11	0.76	5	Demolition of
12 Mar 2012	14:12	VM12	0.13	5	Building No. 16
	13:39	VM13	0.13	5	
	13:53	VM14	0.51	5	
	14:02	VM15	0.38	5	
	14:27	VM16	0.25	5	
	14:21	VM17	0.13	5	
	14:44	VM18	0.13	5	
	14:37	VM19	0.13	5	

Date	Time	Location of Check Points	Result (Max. Point) (mm/s)	Monitoring Duration (Mins)	Location of Demolition Work
	11:02	VM1	1.76	5	
	10:50	VM3	0.25	5	
	11:13	VM5	0.25	5	
	9:30	VM6	0.2	5	
	9:37	VM8	0.2	5	
	9:43	VM9	0.2	5	
40.14 00.40	9:48	VM11	0.53	5	Demolition of
13 Mar 2012	10:02	VM12	0.25	5	Building J & K
	11:25	VM13	0.56	5	
	9:51	VM14	1.75	5	
	9:59	VM15	0.25	5	
	10:23	VM16	0.42	5	
	10:15	VM17	0.38	5	
	10:41	VM18	0.25	5	
	10:32	VM19	0.13	5	





Date	Time	Location of Check Points	Result (Max. Point) (mm/s)	Monitoring Duration (Mins)	Location of Demolition Work
	13:43	VM1	1.14	5	
	13:54	VM3	0.13	5	
	13:24	VM5	0.25	5	
	10:41	VM6	0.13	5	
	10:34	VM8	0.13	5	
	10:53	VM9	0.13	5	/
	14:33	VM11	0.63	5	Demolition of
14 Mar 2012	11:29	VM12	0.13	5	Building 16, J
	11:05	VM13	0.13	5	& K
	11:15	VM14	1.78	5	
	11:23	VM15	0.76	5	
	14:08	VM16	0.13	5	
	14:21	VM17	0.13	5	
	14:01	VM18	0.38	5	
	14:14	VM19	0.13	5	

Date	Time	Location of Check Points	Result (Max. Point) (mm/s)	Monitoring Duration (Mins)	Location of Demolition Work
	11:28	VM1	1.14	5	
	11:20	VM3	0.25	5	
	11:45	VM5	0.25	5	
	10:04	VM6	0.38	5	
	9:57	VM8	0.38	5	
	9:50	VM9	0.38	5	
	10:16	VM11	0.13	5	Demolition of
15 Mar 2012	10:38	VM12	0.13	5	Building 16, J
	10:10	VM13	0.25	5	& K
	10:25	VM14	0.51	5	
	10:32	VM15	0.38	5	
	10:56	VM16	0.13	5	
	10:50	VM17	0.62	5	
	11:05	VM18	0.54	5	
	10:57	VM19	0.13	5	






Date	Time	Location of Check Points	Result (Max. Point) (mm/s)	Monitoring Duration (Mins)	Location of Demolition Work
	13:34	VM1	0.51	5	
	13:43	VM3	0.38	5	
	11:12	VM5	0.25	5	
	10:10	VM6	0.25	5	
	10:04	VM8	0.25	5	
	9:57	VM9	0.13	5	
	10:27	VM11	0.38	5	Demolition of
16 Mar 2012	10:49	VM12	0.13	5	Building 16
	10:19	VM13	0.38	5	
	10:34	VM14	0.38	5	
	10:42	VM15	0.13	5	
	13:57	VM16	1.02	5	
	14:06	VM17	0.13	5	
	13:51	VM18	0.13	5	
	14:00	VM19	1.14	5	

Date	Time	Location of Check Points	Result (Max. Point) (mm/s)	Monitoring Duration (Mins)	Location of Demolition Work
	11:45	VM1	1.02	5	
	11:32	VM3	0.25	5	
	11:53	VM5	0.13	5	
	10:15	VM6	0.13	5	
	10:08	VM8	0.13	5	
	10:02	VM9	0.13	5	
47.14 00.40	10:30	VM11	0.25	5	Demolition of
17 Mar 2012	10:50	VM12	0.13	5	Building 16
	10:23	VM13	0.38	5	
	10:37	VM14	0.54	5	
	10:44	VM15	0.13	5	
	11:10	VM16	0.13	5	
	10:59	VM17	0.13	5	
	11:25	VM18	0.25	5	
	11:16	VM19	0.13	5	







.D. Rof. No. 屋亭書檔案编 -1/3055, 10 (HII) FSD Ref No 通防虚控家 1. ALL DEMOLITION WORK SHALL BE CARRIED OUT MANUALLY BY HAND HELD EQUIPMENT FROM TO DOWN PRECAUTIONARY MEASURES SHALL FOLLOW THE HKCOP FOR DEMOLITION OF BUILDINGS 2004. PROPPING SHALL BE PROVIDED UNDERNEATH ALL FOOT SLAB. LEGEND AREA TO BE DEMOLISHED (SINGLE STOREY CONCRETE BUILDING U.N.O.) VMI PROPOSED VIBRATION MONITORING STATION (1) VIBRATION READINGS SHALL BE TAKEN DAILY DURING DEMOLITION WORKS (IN THE VICINITY OF THE WORKS Key Plan 索引圖 (2) APPROPRIATE ACTIONS SITAL BE TAKEN WHEN VIBRATION REACHES THE FOLLOWING LEVELS ALERT LEVEL ALARM LEVEL ACTION LEVEL BD SUBMISSION 20mm/s 2.5mm/s 3.0mm/s wing Status 製圖狀況 of relevant consultants。 本匯結及其內容的版權是有關關問公司所有 No part of the drawing and the design con may be reproduced without the prior write (3) ALL DEMOLITION WORKS SHALL ...ay we reproduced without the prior written consent relevant consultants. 未經有個額同公司實面同言。不得接點此圖終內任 內容成設計 CEASE IF THE VIBRATION Do not take measurements o 切向直接從靈紙上豐厚尺寸 Check and varity all cimensions on site 所有尺寸必须在工地現場後受及審核 Read this drawing in conjunction with the specification and all other related drawings. 注意起应该保凭信息的复数其它有酬面低一切問題。 REACHES THE ACTION LEVEL, Notly the relevant consusants in reducing in any discrepancy found herein, 加發現內容有任何謬認之道, 應立刻通知有關觀 AND SHALL NOT RESUME UNTIL Client 12 ± MITIGATION MEASURES ARE Desion Consulta PROPOSED AND ACCEPTED BY HERZOG & DE MEURON THE ARCHITECT / ENGINEER whited / A ROCCO 计字 Structural Engineer / RSE E & M Engine ARUP Project 제표 CENTRAL POLICE STATION CONSERVATION AND REVITALISATION A.I. No. F-WP101-004 (OVERALL) VIBRATION MONITORING Scale 比원 Drawn NIE 1:300@A1 P.C. Checked 12 11 T.H. Drawing No. #12 DE-OAP209674-L-100 02 Ol 11 NOU 2011



Demolition Works Central Police Station Compound at No. 10, Hollywood Road Record of Vibration Monitoring

Record of

Vibration Monitoring for

Demolition Works at

Central Police Station Compound at

No. 10, Hollywood Road

Report No. 6

(19 March 2012 ~ 31 March 2012)





Demolition Works Central Police Station Compound at No. 10, Hollywood Road Record of Vibration Monitoring

Stage: Initial Stage (Baseline) for stage 1

Date	Time	Location of Check Points	Result (Max. Point) (mm/s)	Monitoring Duration (Mins)	Location of Demolition Work
23 Dec 2011	11:05	VM1	0.51	5	
23 Dec 2011	14:18	VM4	0.25	5	
23 Dec 2011	14:27	VM5	0.63	5	
23 Dec 2011	13:30	VM6	0.13	5	No demolition
23 Dec 2011	14:40	VM7	0.13	5	activity
23 Dec 2011	14:06	VM8	0.13	5	
23 Dec 2011	13:21	VM9	0.13	5	
23 Dec 2011	13:41	VM10	0.13	5	

Stage: Initial Stage (Baseline) for stage 2

Date	Time	Location of Check Points	Result (Max. Point) (mm/s)	Monitoring Duration (Mins)	Location of Demolition Work
24 February 2012	17:41	VM1	0.25	5	
24 February 2012	17:17	VM3	0.25	5	
24 February 2012	17:50	VM5	0.25	5	
24 February 2012	17:53	VM6	0.32	5	
24 February 2012	17:57	VM8	0.35	5	
24 February 2012	18:02	VM9	0.35	5	
24 February 2012	15:01	VM11	0.13	5	No demolition
24 February 2012	15:57	VM12	0.13	5	activity
24 February 2012	15:37	VM13	1.14	5	
24 February 2012	15:20	VM14	0.13	5	
24 February 2012	15:48	VM15	0.13	5	
24 February 2012	16:18	VM16	0.89	5	
24 February 2012	16:02	VM17	0.13	5	
24 February 2012	16:51	VM18	0.13	5	
24 February 2012	16:39	VM19	0.13	5	





Demolition Works Central Police Station Compound at No. 10, Hollywood Road Record of Vibration Monitoring

Stage: Stage 2 (Notes: No demolition activities for stage 1 during the period of 19 March 2012 to

26 March 2012 during the period on 19 March 2012 to 29 March 2012)

Stage: stage 2

Date	Time	Location of Check Points	Result (Max. Point) (mm/s)	Monitoring Duration (Mins)	Location of Demolition Work
	14:39	VM1	1.27	5	
	15:02	VM3	0.25	5	
	15:38	VM5	0.13	5	
	10:40	VM6	0.13	5	
	10:34	VM8	0.13	5	
	10:26	VM9	0.25	5	
	10:56	VM11	0.25	5	Demolition of
19 Mar 2012	11:27	VM12	0.38	5	Building No. 16
	10:48	VM13	0.13	5	
	11:16	VM14	0.63	5	
	11:36	VM15	0.89	5	
	15:16	VM16	0.25	5	
	15:29	VM17	0.13	5	
	15:10	VM18	0.25	5	
	15:23	VM19	0.13	5	

Date	Time	Location of Check Points	Result (Max. Point) (mm/s)	Monitoring Duration (Mins)	Location of Demolition Work
	11:30	VM1	1.32	5	
	11:17	VM3	0.25	5	
	11:47	VM5	0.13	5	
	10:01	VM6	0.25	5	
	9:53	VM8	0.25	5	
	9:45	VM9	0.38	5	
	10:17	VM11	0.25	5	Demolition of
20 Mar 2012	10:41	VM12	0.13	5	Building No. 16
	10:08	VM13	0.25	5	
	10:24	VM14	0.89	5	
	10:35	VM15	0.13	5	
	10:59	VM16	0.25	5	
	10:52	VM17	0.13	5	
	11:16	VM18	0.25	5	
	11:06	VM19	0.13	5	





Date	Time	Location of Check Points	Result (Max. Point) (mm/s)	Monitoring Duration (Mins)	Location of Demolition Work
	11:57	VM1	1.43	5	
	10:55	VM3	0.38	5	
	10:43	VM5	0.13	5	
	10:05	VM6	0.13	5	
	9:57	VM8	0.13	5	
	9:50	VM9	0.13	5	
	10:23	VM11	0.38	5	Demolition of
21 Mar 2012	11:35	VM12	0.13	5	Building 16
	10:14	VM13	0.38	5	
	10:30	VM14	0.92	5	
	11:42	VM15	0.52	5	
	11:03	VM16	0.25	5	
	11:19	VM17	0.25	5	
	11:18	VM18	0.34	5	
	11:10	VM19	0.13	5	

Date	Time	Location of Check Points	Result (Max. Point) (mm/s)	Monitoring Duration (Mins)	Location of Demolition Work
	13:58	VM1	1.38	5	
	14:09	VM3	0.42	5	
	13:44	VM5	0.13	5	
	13:15	VM6	0.38	5	
	13:09	VM8	0.38	5	
	13:03	VM9	0.38	5	
	13:32	VM11	0.52	5	Demolition of
22 Mar 2012	14:46	VM12	0.25	5	Building 16
	13:24	VM13	0.52	5	
	13:38	VM14	0.87	5	
	14:52	VM15	0.32	5	
	14:12	VM16	0.25	5	
	14:36	VM17	0.13	5	
	14:28	VM18	0.25	5	
	14:20	VM19	0.13	5	





Date	Time	Location of Check Points	Result (Max. Point) (mm/s)	Monitoring Duration (Mins)	Location of Demolition Work
	9:52	VM1	1.43	5	
	10:02	VM3	0.34	5	
	9:40	VM5	0.13	5	
	9:10	VM6	0.13	5	
	9:04	VM8	0.25	5	
	8:53	VM9	0.25	5	
	9:25	VM11	0.48	5	Demolition of
23 Mar 2012	10:42	VM12	0.3	5	Building 16
	9:18	VM13	0.48	5	
	9:32	VM14	0.98	5	
	10:48	VM15	0.34	5	
	10:09	VM16	0.25	5	
	10:29	VM17	0.25	5	
	10:22	VM18	0.25	5	
	10:16	VM19	0.13	5	

Date	Time	Location of Check Points	Result (Max. Point) (mm/s)	Monitoring Duration (Mins)	Location of Demolition Work
	10:53	VM1	1.07	5	
	11:02	VM3	0.58	5	
	10:34	VM5	0.38	5	
	9:35	VM6	0.25	5	
	9:42	VM8	0.25	5	
	9:48	VM9	0.13	5	
	10:06	VM11	0.25	5	Demolition of
24 Mar 2012	11:43	VM12	0.38	5	Building 16
	9:59	VM13	0.25	5	
	10:13	VM14	0.38	5	
	11:57	VM15	0.25	5	
	11:19	VM16	0.13	5	
	11:39	VM17	0.13	5	
	11:08	VM18	0.13	5	
	11:28	VM19	0.13	5	





Date	Time	Location of Check Points	Result (Max. Point) (mm/s)	Monitoring Duration (Mins)	Location of Demolition Work
	11:19	VM1	0.25	5	
	11:27	VM3	0.25	5	
	11:46	VM5	0.51	5	
	9:53	VM6	0.25	5	
	9:47	VM8	1.02	5	
	9:39	VM9	0.13	5	
	12:01	VM11	0.13	5	Demolition of
26 Mar 2012	10:28	VM12	0.51	5	Building 16
	10:02	VM13	0.13	5	
	10:13	VM14	0.38	5	
	10:36	VM15	0.25	5	
	10:53	VM16	0.13	5	
	10:45	VM17	0.13	5	
	11:07	VM18	0.13	5	
	10:59	VM19	0.13	5	

Date	Time	Location of Check Points	Result (Max. Point) (mm/s)	Monitoring Duration (Mins)	Location of Demolition Work
	9:56	VM1	1.27	5	
	10:08	VM3	0.38	5	
	9:42	VM5	0.43	5	
	8:58	VM6	0.89	5	
	8:50	VM8	1.05	5	
	8:42	VM9	1.02	5	
	9:24	VM11	0.48	5	Demolition of Building 16, Revetment Wall
27 Mar 2012	10:52	VM12	0.25	5	
	9:03	VM13	0.51	5	
	9:12	VM14	0.78	5	
	11:01	VM15	0.38	5	
	10:23	VM16	0.13	5	
	10:40	VM17	0.13	5	
	10:16	VM18	0.25	5	
	10:32	VM19	0.13	5	





Date	Time	Location of Check Points	Result (Max. Point) (mm/s)	Monitoring Duration (Mins)	Location of Demolition Work
	14:39	VM1	0.51	5	
	15:02	VM3	0.25	5	
	15:38	VM5	0.25	5	
	10:40	VM6	1.01	5	
	10:34	VM8	0.87	5	
	10:26	VM9	0.24	5	Demolition of Building 16, Revetment Wall
	10:58	VM11	0.37	5	
28 Mar 2012	11:29	VM12	0.12	5	
	10:50	VM13	0.24	5	
	11:18	VM14	0.37	5	
	11:38	VM15	1.25	5	
	15:18	VM16	0.15	5	
	15:31	VM17	0.15	5	
	15:12	VM18	0.52	5	
	15:25	VM19	0.15	5	

Date	Time	Location of Check Points	Result (Max. Point) (mm/s)	Monitoring Duration (Mins)	Location of Demolition Work
	11:01	VM1	1:13	5	
	11:17	VM3	0.25	5	
	10:42	VM5	0.13	5	
	9:59	VM6	0.45	5	
	9:52	VM8	0.45	5	
	9:45	VM9	0.45	5	
	10:12	VM11	0.33	5	Demolition of Building 16, Revetment Wall
29 Mar 2012	11:58	VM12	0.33	5	
	10:28	VM13	0.78	5	
	10:19	VM14	0.33	5	
	13:15	VM15	0.33	5	
	11:25	VM16	0.25	5	
	11:47	VM17	0.13	5	
	11:40	VM18	0.25	5	
	11:32	VM19	0.13	5	



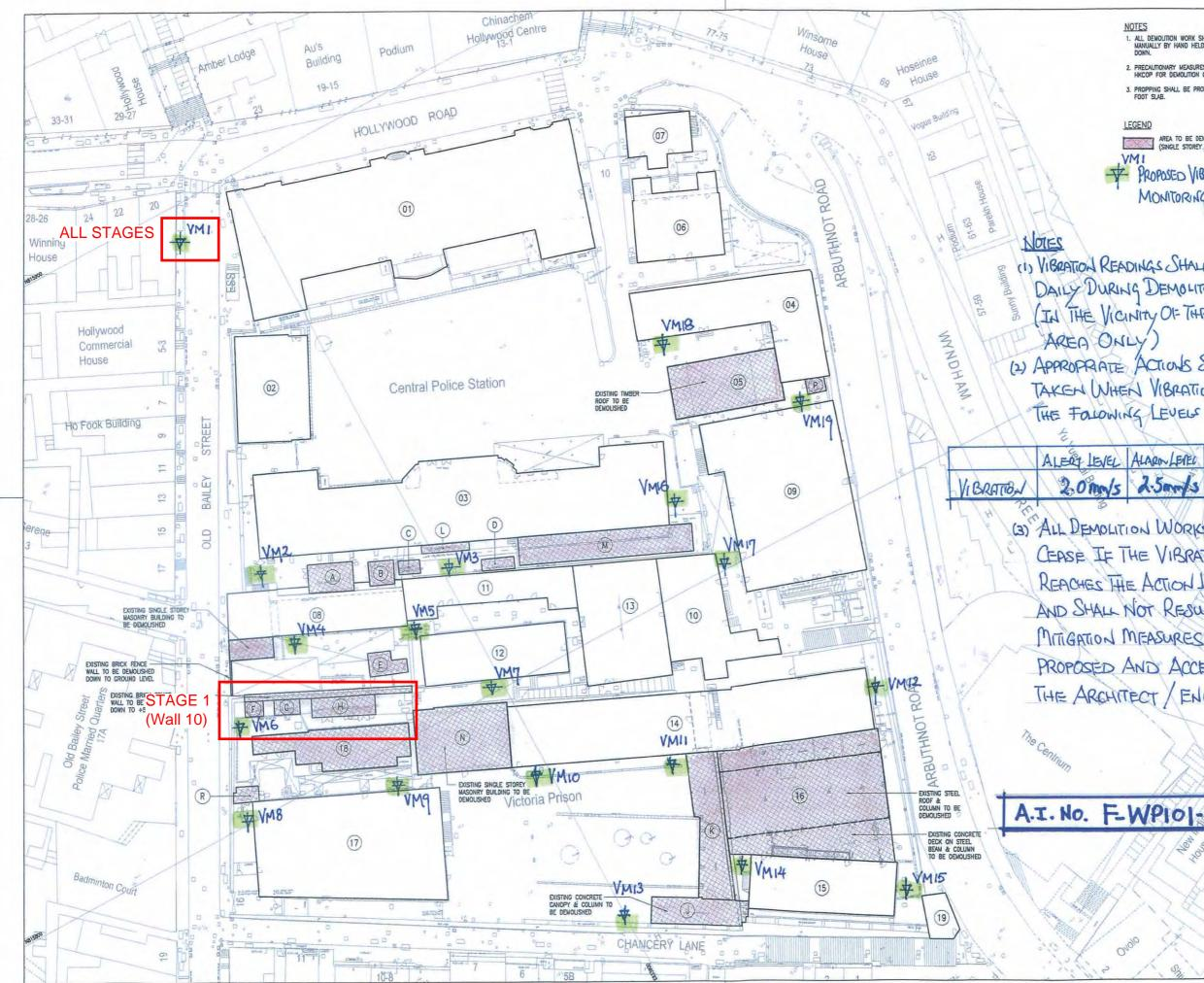


Date	Time	Location of Check Points	Result (Max. Point) (mm/s)	Monitoring Duration (Mins)	Location of Demolition Work
	11:04	VM1	0.25	5	
	10:53	VM3	0.13	5	
	11:18	VM5	0.51	5	
	9:08	VM6	1.02	5	
	9:02	VM8	0.89	5	
	9:20	VM9	0.25	5	Demolition of Building B, 16, Revetment Wall
	9:39	VM11	0.38	5	
30 Mar 2012	9:57	VM12	0.13	5	
	9:29	VM13	0.25	5	
	9:45	VM14	0.38	5	
	10:05	VM15	1.27	5	
	10:38	VM16	0.13	5	
	10:23	VM17	0.13	5	
	10:48	VM18	0.51	5	
	10:31	VM19	0.13	5	


Date	Time	Location of Check Points	Result (Max. Point) (mm/s)	Monitoring Duration (Mins)	Location of Demolition Work
	14:17	VM1	0.87	5	
	14:24	VM3	0.54	5	
	14:05	VM5	0.25	5	
	13:33	VM6	1.12	5	
	13:24	VM8	0.92	5	
	13:12	VM9	0.78	5	Demolition of Building B, 16, Revetment Wall
	13:44	VM11	0.47	5	
31 Mar 2012	15:20	VM12	0.25	5	
	13:59	VM13	0.27	5	
	15:53	VM14	0.52	5	
	15:27	VM15	0.25	5	
	14:37	VM16	0.13	5	
	15:02	VM17	0.13	5	
	14:53	VM18	0.25	5	
	14:44	VM19	0.13	5	







.D. Rof. No. 展示要招高编 -1/3055, 10 (HII) FSD Ref No 通防虚控家 1. ALL DEMOLITION WORK SHALL BE CARRIED OUT MANUALLY BY HAND HELD EQUIPMENT FROM TO PRECAUTIONARY MEASURES SHALL FOLLOW THE HKCOP FOR DEMOLITION OF BUILDINGS 2004. PROPPING SHALL BE PROVIDED UNDERNEATH ALL FOOT SLAB. LEGEND AREA TO BE DEMOLISHED (SINGLE STOREY CONCRETE BUILDING U.N.O.) VMI PROPOSED VIBRATION MONITORING STATION (1) VIBRATION READINGS SHALL BE TAKEN DAILY DURING DEMOLITION WORKS (IN THE VICINITY OF THE WORKS Key Plan 索引圖 (2) APPROPRIATE ACTIONS SITAL BE TAKEN WHEN VIBRATION REACHES ALERT LEVEL ALARM LEVEL ACTION LEVEL BD SUBMISSION 20mm/s 2.5mm/s 3.0mm/s wing Status 製圖狀況 of relevant consultants。 本匯結及其內容的版權是有關關問公司所有 - No part of the drawing not 範疇同公司所有. - No part of the drawing and the dealign contained here may be represented without the prior written consert (relevant consultants, 未述有種類的公司書面同意,不得接到走面於內任的 内容成設計。 (3) ALL DEMOLITION WORKS SHALL CEASE IF THE VIBRATION Do not take measurements o 切向直接從靈紙上豐厚尺寸 Check and varity all cimensions on site 所有尺寸必须在工地現場後受及審核 Read this drawing in conjunction with the specification and all other related drawings. 注意起应该保凭信息的复数其它有酬面低一切問題。 REACHES THE ACTION LEVEL, Notly the relevant consusants in reducing in any discrepancy found herein, 加發現內容有任何謬認之道, 應立刻通知有關觀 AND SHALL NOT RESUME UNTIL Client 12 ± MITIGATION MEASURES ARE Desion Consulta PROPOSED AND ACCEPTED BY HERZOG & DE MEURON ervation Architec THE ARCHITECT / ENGINEER whited / A ROCCO 计字 Structural Engineer / RSE E & M Engine ARUP Project 제표 CENTRAL POLICE STATION CONSERVATION AND REVITALISATION A.I. No. F-WP101-004 (OVERALL) VIBRATION MONITORING Scale 比원 Drawn NIE 1:300@A1 P.C. Checked 12 11 T.H. Drawing No. #12 DE-OAP209674-L-100 02 Ol 11 NOU 2011



.D. Rof. No. 屋亭書檔案编 -1/3055, 10 (HII) FSD Ref No 通防虚控案(1. ALL DEMOLITION WORK SHALL BE CARRIED OUT MANUALLY BY HAND HELD EQUIPMENT FROM TO DOWN PRECAUTIONARY MEASURES SHALL FOLLOW THE HKCOP FOR DEMOLITION OF BUILDINGS 2004. PROPPING SHALL BE PROVIDED UNDERNEATH ALL FOOT SLAB. LEGEND AREA TO BE DEMOLISHED (SINGLE STOREY CONCRETE BUILDING U.N.O.) VMI PROPOSED VIBRATION MONITORING STATION (1) VIBRATION READINGS SHALL BE TAKEN DAILY DURING DEMOLITION WORKS (IN THE VICINITY OF THE WORKS Key Plan 索引圖 (2) APPROPRIATE ACTIONS SITAL BE TAKEN WHEN VIBRATION REACHES THE FOLLOWING LEVELS ALERT LEVEL ALARM LEVEL ACTION LEVEL BD SUBMISSION 20mm/s 2.5mm/s 3.0mm/s wing Status 製圖狀況 of relevant consultants。 本匯結及其內容的版權是有關關問公司所有 No part of the drawing and the design con may be reproduced without the prior write (3) ALL DEMOLITION WORKS SHALL ...ay we reproduced without the prior written consent relevant consultants. 未經有個額同公司實面同言。不得接點此圖終內任 內容成設計 CEASE IF THE VIBRATION Do not take measurements o 切向直接從靈紙上豐厚尺寸 Check and varity all cimensions on site 所有尺寸必须在工地現場後受及審核 Read this drawing in conjunction with the specification and all other related drawings. 注意起应该保凭信息的复数其它有酬面低一切問題。 REACHES THE ACTION LEVEL, Notly the relevant consusants in reducing in any classepancy found herein。 如登現內容有任何謬認之道,應立刻通知有關觀 AND SHALL NOT RESUME UNTIL Client 12 ± MITIGATION MEASURES ARE Desion Consulta PROPOSED AND ACCEPTED BY HERZOG & DE MEURON THE ARCHITECT / ENGINEER whited / A ROCCO 计字 Structural Engineer / RSE E & M Engine ARUP Project 제표 CENTRAL POLICE STATION CONSERVATION AND REVITALISATION A.I. No. F-WP101-004 (OVERALL) VIBRATION MONITORING Scale 比원 Drawn NIE 1:300@A1 P.C. Checked 12 11 T.H. Drawing No. #12 DE-OAP209674-L-100 02 Ol 11 NOU 2011